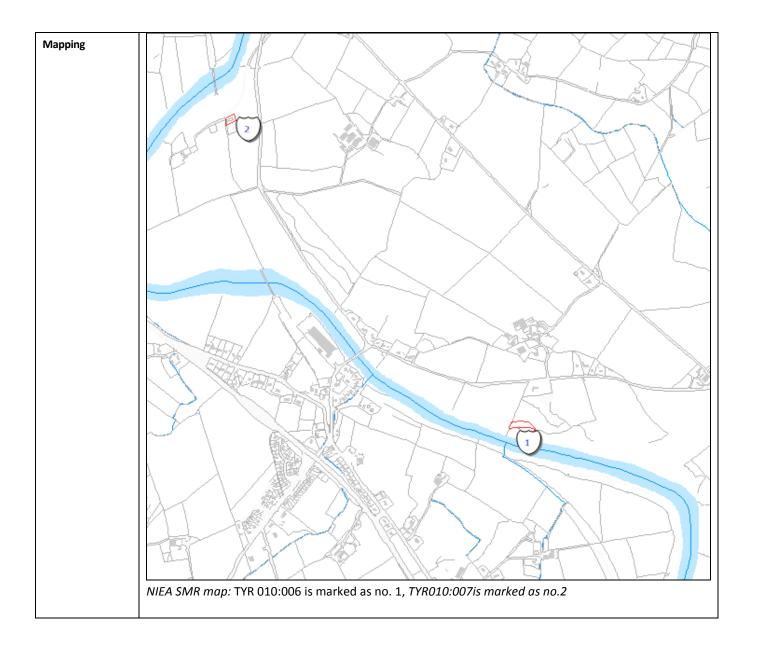

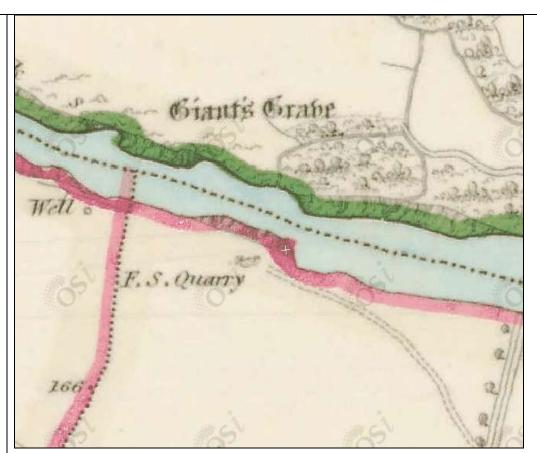
Asset Ref No.	TYR 010:006 Lisky Court Tomb		
Heritage Type	Built		
	Megalithic Tomb		
Location	OS 6-inch map	TVD OOF	
	sheet	TYR 005	
	Townland	Lisky	
	Parish	Camus	
	LCA	Foyle Valley	
	ITM		
	Coordinates		
	NG Coordinates	H3575090510	
Protection Status	SMR; Scheduled Area		
Condition	Good (Substantial remains)		
Ownership (if	State Care		
known)	State Care		
	set 2 on either si is 2.8m long x 1.0 chamber may be	site survives as a court tomb chamber aligned E/W consisting of a split boulder backstone to E &4 slabs set 2 on either side forming the chamber walls. A low sill stone closes the W end of the chamber, which is 2.8m long x 1.6m wide. All of the slabs are, on average, 0.4m high. A stone lying immediately W of the chamber may be a fallen lintel [4/7/91]. The site is still much the same, but is more densely covered in scrub and a mature holly bush grows out from the possible chamber. The rise on which the site is located is badly trampled.	
Landscape Context (setting)	Located within the townland of Liskey, just east of Victoria Bridge, within a wooded area on the north bank of the River Mourne and south of the B165 road, and relatively low lying at 30m OD. This site is located approximately 1.5km southwest of Wedge tomb TYR002:007.		
Site Appraisal	This is a scheduled site and area and is in State Care, which is an indication of its significance to the archaeological record of Northern Ireland.		
Sensitivity	This site is located in woodland and thusly is not likely to be interfered with by agricultural activity. It is also in state care and is therefore afforded strong protection under law.		
Associations:	This site is not directly associated with any other monuments that are similar in either type or date, however, it is located 1.2km northwest of a Cist Burial (TYR010:015); 1.5km southeast of Camus Church (TYR010:007 Scheduled Monument); 2.4km northeast of Carnmore Court Tomb (TYR 017:023); 2km southwest of Standing stone (TYR 010:008) and 2.2km east of Standing Stone (TYR 009:006).		
Recommendations	This site is highly accessible, being close to both the B165 road and the town of Victoria Bridge. Given the relatively short distance to other Scheduled monuments (Camus Church & Carnmore Court Tomb) as well as a number of other sites located to the southeast, there is a definite visitor potential.		





NIEA SMR map: TYR 005:002 is marked as no. 1



1st ed OS Map extract (1829-1842)(www.osi.ie)

