
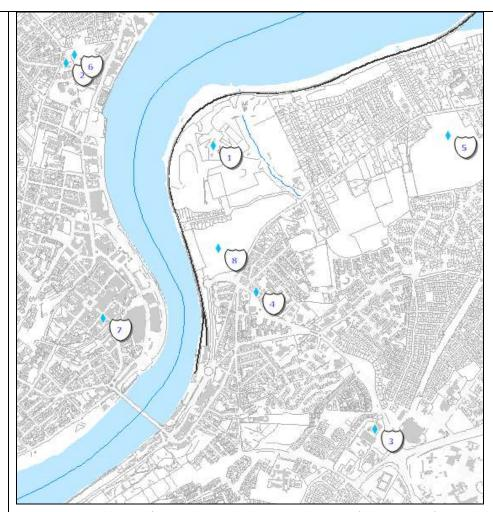
Asset Ref No.	LDY 014:072 Fortification: Ebbrington Barracks	
Heritage Type	Built	
Location	OS 6-inch map sheet	LDY 014
	Townland	Clooney
	Parish	Clondermot
	LCA	Foyle Valley
	ITM Coordinates	
	NG Coordinates	C4409016960
Protection Status	Scheduled Area	C4403010300
Condition	Substantial Remains	
Ownership (if known)	Substantial Nema	IIIIS
Site Description	On the site of the 1690 siege battery and camp, this â€~star' fortification was constructed from 1840 and is the finest example of a defensible barracks in Northern Ireland.  Renovation works at Ebrington barracks were carried out in May 2005 under archaeological supervision. Ivy was cleared from the fort walls and a service trench, 0.3m deep, was mechanically excavated. No evidence of archaeological features or deposits was identified during this work [G&L,2006].	
Landscape Context (setting)	Located on the east bank of the River Foyle, on Limavady road to the southwest of St. Columb's Church (LDY014:002).	
Site Appraisal	This is a scheduled site and area, which is an indication of its significance to the archaeological record of Northern Ireland.	
Sensitivity	This site is a former British Army Barracks, built in 1841 and decommissioned in 2006. The site is currently under regeneration, which will find new uses for the buildings preserving them into the future.	
Associations:	The site is associated with a number of other defence heritage sites in this part of Derry, including British Army and US defence forces buildings (see maps below).	
Recommendations	The site is currently accessible and is often visited by people who also visit ST. Columb's Park and the Peace Bridge.	

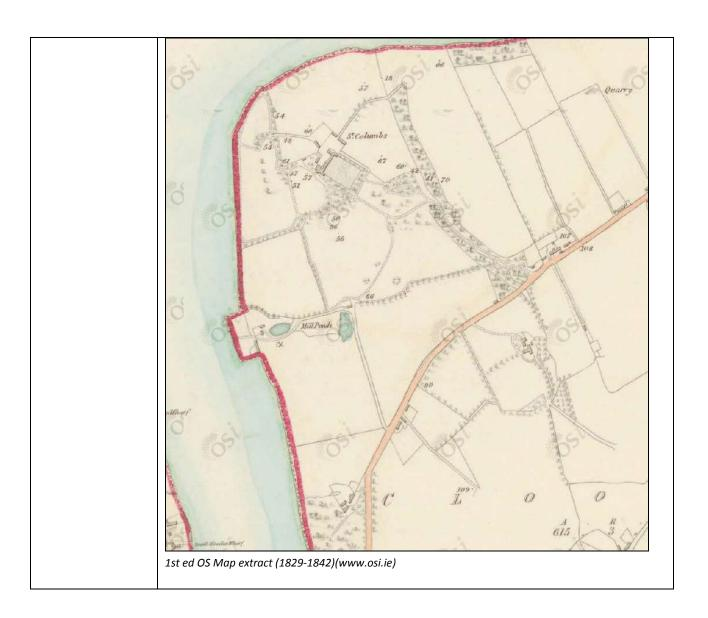
## Mapping

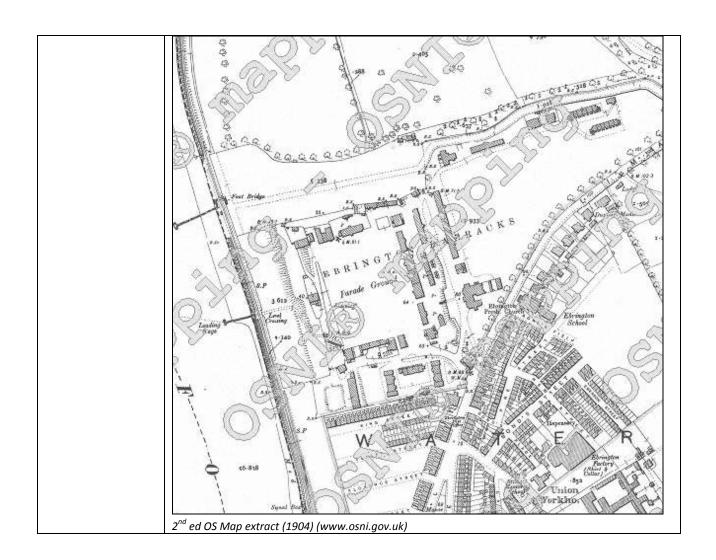


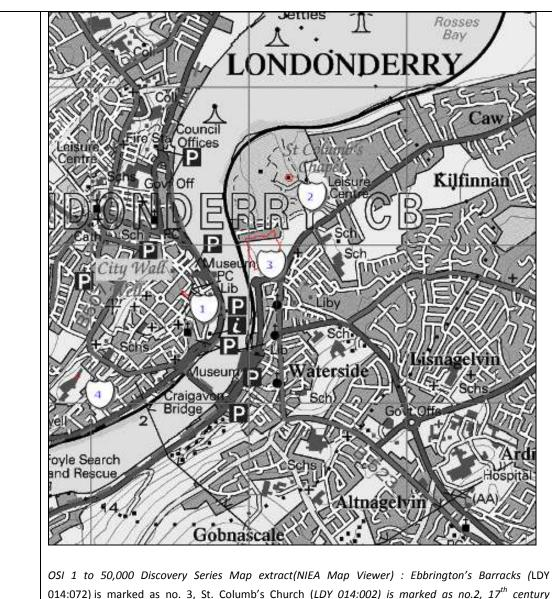
NIEA SMR map: Ebbrington's Barracks (LDY 014:072) is marked as no. 2, St. Columb's Church (LDY 014:002) is marked as no.1.



NIEA SMR map: Ebbrington's Barracks is marked no.8, Headquarters (Object no. 209) is marked no.1, Training Unit (Object no. 211) is marked no.2, US Naval Communications Station (Object no. 313) is marked no.3, Air Raid Shelter (Object no. 342) is marked no.4, US Communication Station (Object no. 346) is marked no.5, US Navy Headquarters (Object no. 389) is marked no.6, Nodal point (Object no. 560) is marked no.7.







014:072) is marked as no. 3, St. Columb's Church (LDY 014:002) is marked as no.2,  $17^{th}$  century windmill~(LDY014:0500)~is~marked~no.4~and~Linear~Cellars~East~wall~(LDY~014:035)~is~marked~as~no.~1.

References	NIEA SMRs
Plates	
Additional Notes	
Additional Notes	