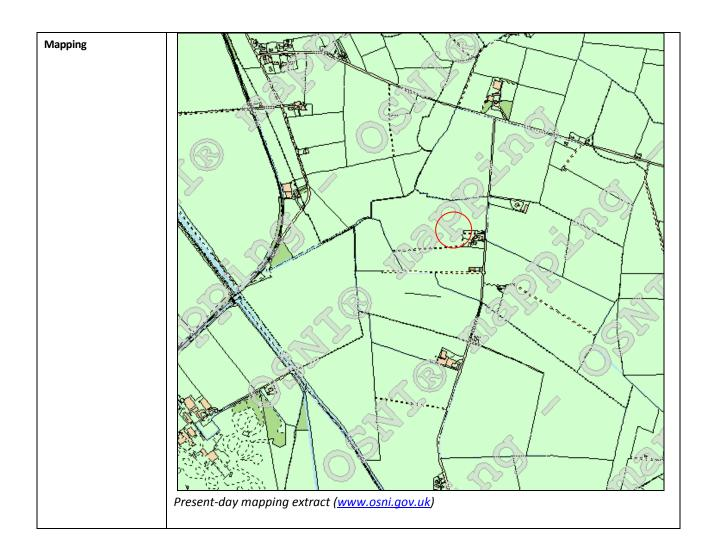
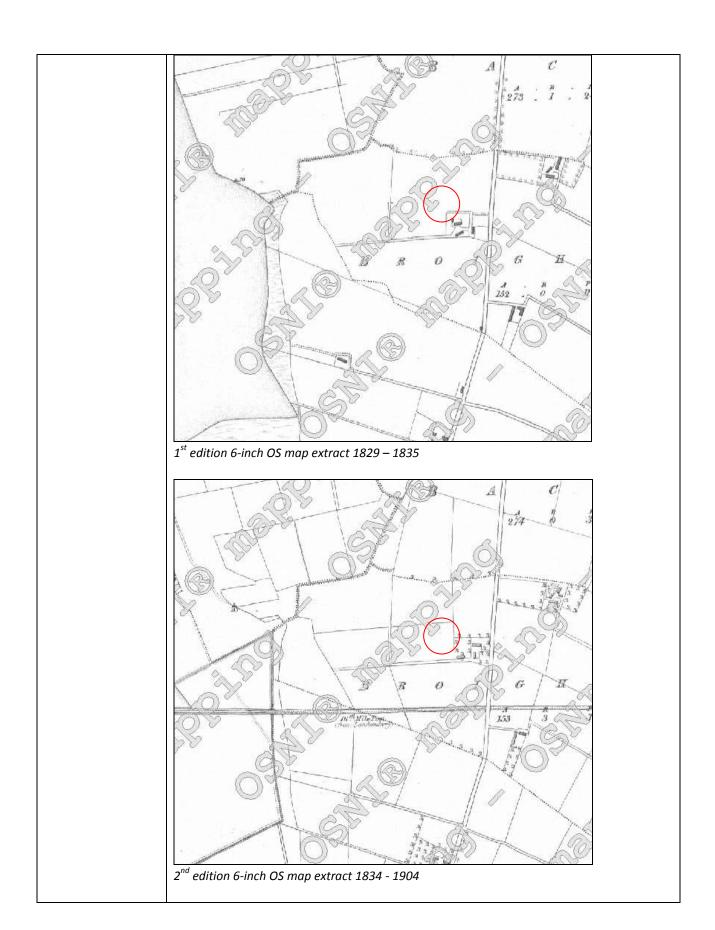
Asset Ref No.	LDY009:008 Findspot: Broighter Hoard	
Heritage Type	Built	
	Prehistoric early Iron Age artefacts	
Location	OS 6-inch map sheet	009
	Townland	Broighter
	Parish	Tamlaght Finlagan
	LCA	Foyle Alluvial Plain
	ITM Coordinates	264650, 425760
	NG Coordinates	C6465025760
Protection Status	SMR	
Condition	Findspot	
Ownership	State owned	
(if known)		
Site Description	This hoard of beautifully worked gold objects was found by a farmer while ploughing in 1896. It contains a highly decorated, thick gold neck torc, a bowl, 2 necklaces made of twisted ropes of gold, 2 bar torcs & an exquisite gold model of a boat, complete with benches, oars & mast. They were probably deposited some time after 100 B.C. The hoard is now on display in the National Museum, Kildare St., Dublin. See SM7 for further details & photographs of the hoard.	
Landscape Context (setting)	Found during ploughing in Broighter townland.	
Site Appraisal	This is an SMR site.	
Sensitivity	The finds are removed from their original findspot and housed in NMI Dublin.	
Associations		
Recommendations	Cochraner, JRSAI, Vol. 32, 1902, 212-224	
	OS Field Report No. 40	
	Raftery, B., 184, 181-9	







Extract from NIEA SMR MapViewer of the site (Map ID No. 1)


References

http://maps.ehsni.gov.uk/MapViewer/Default.aspx

Plates



Broighter Hoard: Full collection



Broigher Hoard: Miniature boat



Broighter Hoard: Broigher Collar

