

Three storey, (with fourth storey within mansard roof), four-bay, mid terrace building set at the back edge of the pavement. White painted red brick façade, rendered mouldings, natural slate mansard roof. At mansard roof level, on the half of the elevation to left-hand side is a gable of two bays, topped with ball finial. On the right-hand half of the building, a balustrade remains with dormer window behind. 3 No. double-height rendered pilasters running from first floor to second, with composite capitals, supporting a deep projecting cornice course with moulded brackets. All topped with ball finials. Windows mainly one-over-one vertical sliding sash painted timber windows, pane size all unequal at first floor, and all equal at second floor. 2no. paired, six-over-one arch headed windows within gable. All windows at first floor with small pediments; first floor left side contains canted projecting bay window with casements. At ground floor, plain pilasters with paired console brackets supporting cornice. Swan-neck pediments to either side of modern shopfront with separate entrance to side, plastic signage and external metal roller shutter.

## History

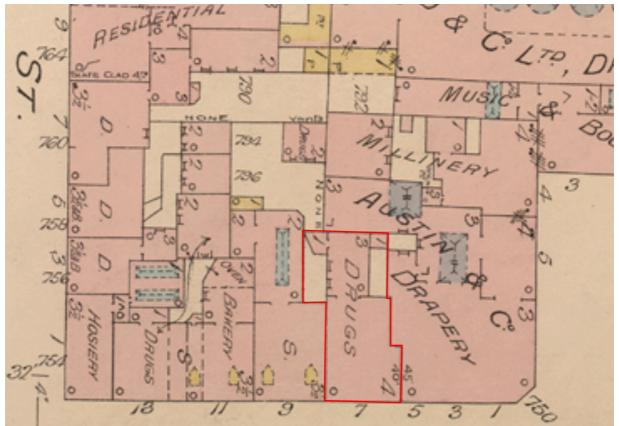
Date stone on building '1765-1903'. Archive photographs attached show this building c.1890 and c.1905 and illustrate changes in that period. Parts of the building could date from the mid18th century onwards.

### **Owners/Tenants**


1876	Eames & Co.
1879	Henry J Prior, druggist
1884	Henry M Prior
1889	Henry M Prior
1895	Henry M Prior
1902	demolished
1905	Prior & Co.; Wm Coates& Son, Ltd
1909	Prior & Co.; Alex M'Clean
1918	Prior & Co.; Pearl Life Assurance, office
1927	Prior & Co.; Pearl Life Assurance, office
1935	Prior & Co.; Pearl Life Assurance, office
1941	Prior & Co., David Chambers; Pearl Life Assurance, office

1949 Prior & Co., David Chambers; Pearl Life Assurance, office


- 1953Prior & Co.; Pearl Life Assurance, office1975chemist
- 2011 Specsavers




7 Ferryquay Street, Valuation Map, 1899



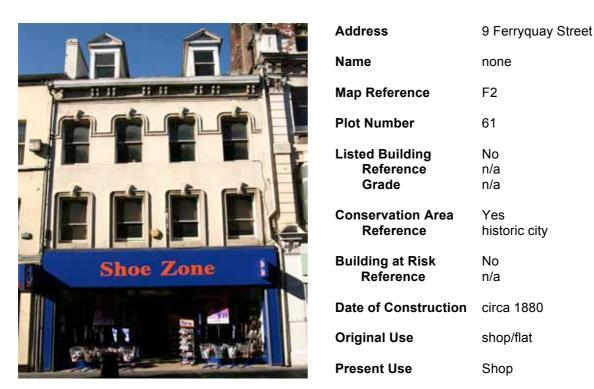
7 Ferryquay Street, circa 1890



7 Ferryquay Street, circa 1905



7 Ferryquay Street, circa 1975



Three-storey, four bay, mid-terrace building, set at the back edge of the pavement, with painted, smooth rendered façade and natural slate double pitched roof with 2no. pitched roof dormers. 8no. pairs of moulded eaves brackets. Decorative rendered window surrounds with decorative keystones. One-over-one vertical sliding painted timber sash windows, unequal pane sizes at first floor. Contemporary shopfront and signage.

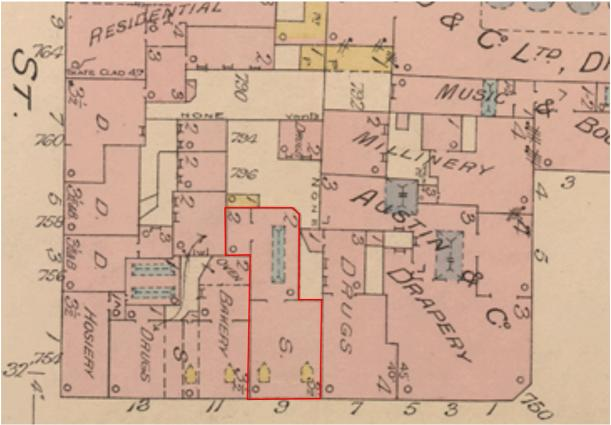
### History

1899 valuation map indicates the building was being used as a shop. Used as a shoe shop from circa 1895 to date.


### **Owners/Tenants**

9 Ferryquay Street


1876 1879 1884 1889 1895 1905 1905	Samuel Bredin S Bredin, fancy hardware Samuel Bredin Ferris Pinkerton Tyler & Sons; Francis Halligan John Tyler & Sons, Ltd John Tyler & Sons, Ltd; Harold Child
	•
1918	John Tyler & Sons, Ltd
1927	John Tyler & Sons, Ltd
1935	John Tyler & Sons, Ltd
1941	John Tyler & Sons, Ltd; Nurse Phillips; Liverpool Victoria Insurance Co.
1949	John Tyler & Sons, Ltd; Nurse Phillips; Liverpool Victoria Insurance Co.
1953	John Tyler & Sons, Ltd, Liverpool Victoria Insurance Co.
1975	Tyler's, shoe shop
2012	Shoe Zone



9 Ferryquay Street, Valuation Map, 1899



7 Ferryquay Street, circa 1890



9 Ferryquay Street, circa 1970

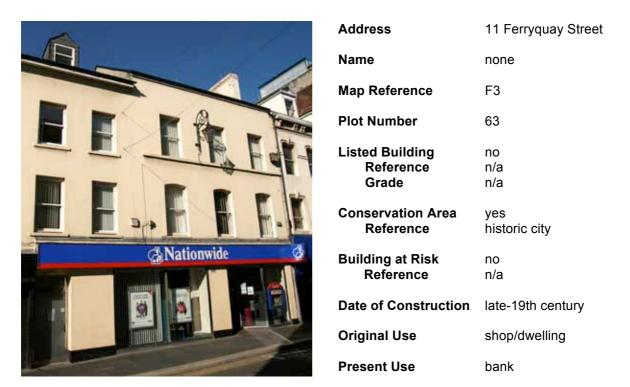
### **Archive Articles**



Derry Almanac, 1889

<text>

Derry Almanac, 1949



Three-bay, three-storey, mid-terrace property set at the back edge of the pavement. Double pitched slate roof. Painted, smooth rendered façade above first floor sill level. Shallow arched headed openings at first floor, square headed at second floor. String course at second floor window sill level. One-overone painted timber, vertical sliding sash windows to front facade. Contemporary shopfront and fascia sign. Financial services use extends into first two bays of adjoining property to left at ground floor.

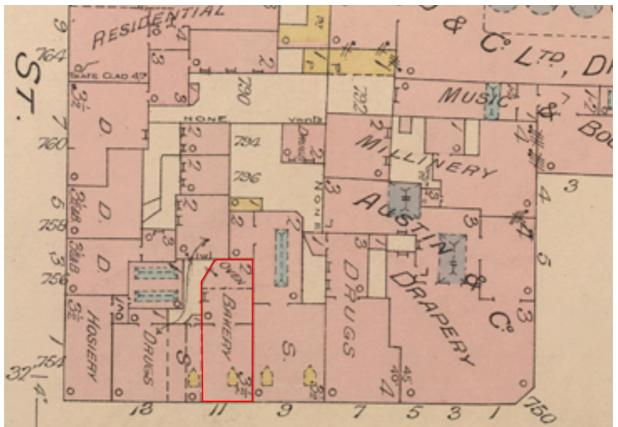
### History

1899 valuation map indicates the left-hand side of the building was being used as a shop at ground floor and right-hand side as a bakery with ovens in the rear courtyard. Henry Thompson, cook and confectionery shop (bakery) from before 1876 to c. 1930, taken over by Stevenson & Co. Ltd, c.1930.


### **Owners/Tenants**

11 Ferryquay Street

1876	Henry Thompson
1879	Henry Thompson, confectioner
1884	Henry Thompson
1889	Henry Thompson
1895	Henry Thompson
1905	Henry M Thompson
1909	Henry M Thompson
1918	Henry Thompson
1927	Henry Thompson
1941	Hugh Stevenson & Co. Ltd
1949	Hugh Stevenson & Co. Ltd
1953	Hugh Stevenson & Co. Ltd
1975	Wings
2007	Nationwide Building Society
2012	Nationwide Building Society



11 Ferryquay Street, Valuation Map, 1899

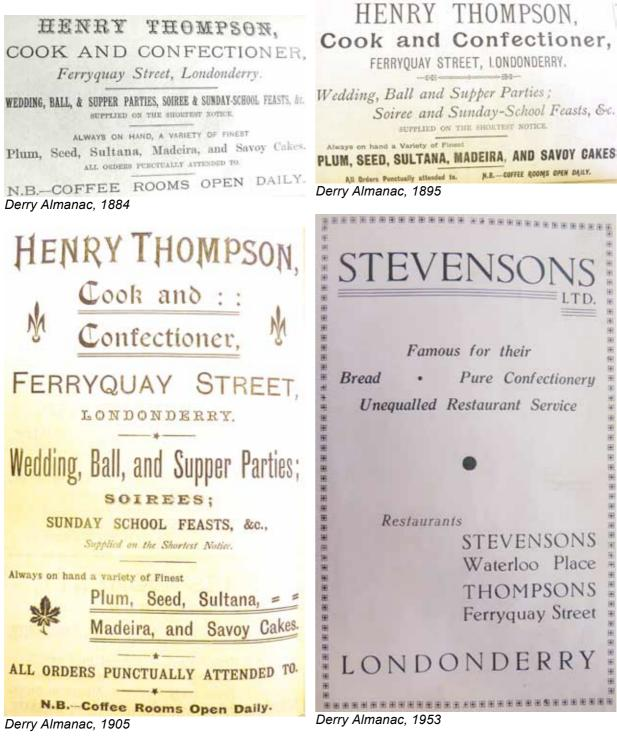


11 Ferryquay Street, circa 1890



11 Ferryquay Street, circa 1975

Produced by Oliver Brown Partnership Limited March 2012





Four-bay, three-storey, mid-terrace building, formerly two properties set at the back edge of the pavement. Double pitched slate roof with two pitched roofed dormers. One-over-one, vertical sliding painted timber sash windows to front elevation. Contemporary shopfront with external roller shutters. Financial services use of adjoining property to right extended into first two-bays at ground floor of this property.

### History

1899 site valuation map indicates the previous building on the site was divided in two, used in part, as a drug store (chemist), building demolished and site re-developed late-20th century.

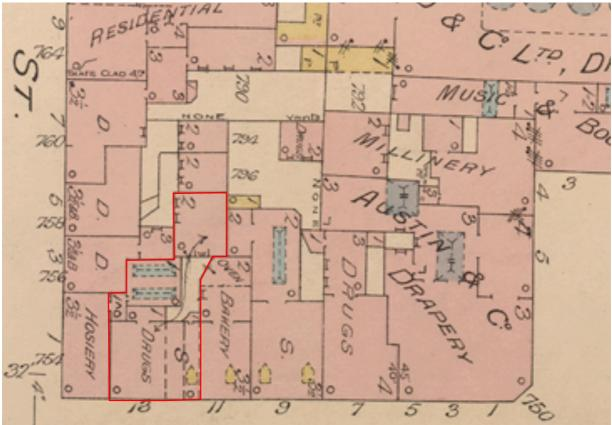
### **Owners/Tenants**

15 Ferryquay Street


- 1876 Bible & Colportage Society
- 1879Bible & Colportage Society
- 1884 Bible & Colportage Society, John Forrester, agent; J J Johnston, surgeon dentist
- 1889 Bible & Colportage Society, John Forrester, agent; William Harman
- 1895 John Forrester; James Curruthers
- 1905 John Forrester
- 1909Johnson Brothers; dry cleaners
- 1918 Johnson Bros
- 1941 Hugh Stevenson & Co. Ltd
- 1949 Hugh Stevenson & Co. Ltd
- 1953 Hugh Stevenson & Co. Ltd
- 1975 Golden Crust
- 2007 Nationwide Building Society
- 2011 Nationwide Building Society

# 15\* Ferryquay Street

1876 1879 1884 1889 1895 1905 1909 1918 1927 1935 1941 1949 1953 1975 2007	J & G McCaul J & G McCaul, druggist J & G McCaul J & G McCaul James McCaul & Co. James McCaul & Co., David Mackey James McCaul & Co., Miss Slater Craig & Wellwood Ltd Craig & Wellwood Ltd Craig & Wellwood Ltd, chemists Craig & Wellwood Ltd Craig & Wellwood Ltd
2007	Castle Jewellers
2012	Secrets



15 Ferryquay Street, Valuation Map, 1899



13-15 Ferryquay Street, Derry Almanac, 1871



15 Ferryquay Street, circa 1935



15 Ferryquay Street, circa 1975

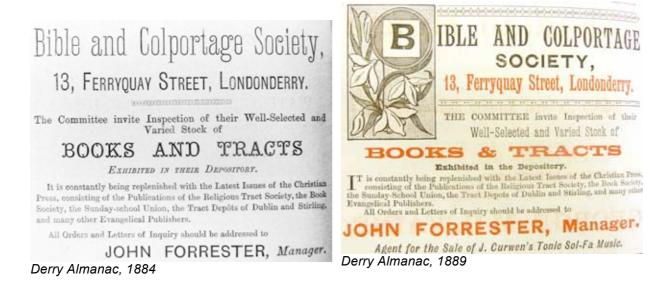


15 Ferryquay Street, circa 1975

## **Archive Articles**



Derry Almanac, 1871





URUG AND APOTHECARY HALLS, FERRYQUAY STREET and WILLIAM STREET, DERRY, ESTABLISHED FOR THE SALE OF DERRY, ESTABLISHED FOR THE SALE OF OBSISTANTION OF THE COMPOUNDING OF Physicians' and Surgeons' Prescriptions. .... J. M'CAUL & CO., Unbolesale family Druggists, CHEMISTS, MD UICENTIATE APOTHECARIES, Ferryquay Street and William Street, Londonderry.

CITY

Every Drug, Chemical and Pharmaceutical Preparation, Surgical Appliance, Patent Medicine, Perfume, Toilet Requisite, &c., within the province of the Business or Profession, kept in Stock, and Special care is given to the addition of all New Preparations, when their efficiency is fully established.

PARCELS to any part of the Country Carefully Packed and Forwarded on Receipt of Order.

Derry Almanac, 1895



Dispensing & Photographic Chemists,

# Ferryquay Street, ~ Londonderry.

PRESCRIPTIONS CAREFULLY COMPOUNDED

Prugs of all kinds, Chemicals, and Proprietary Medicines kept in Stock.

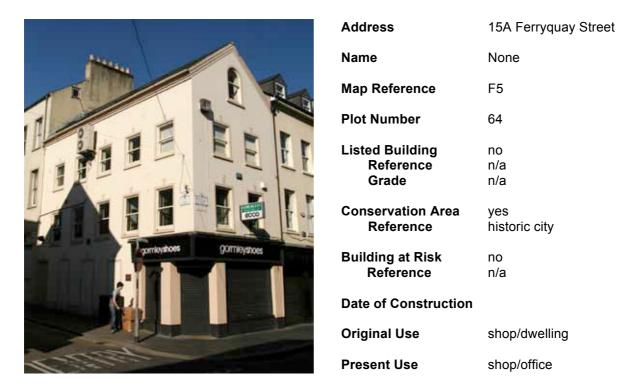
PHOTOGRAPHIC REQUISITES, &c.

"NASOL" Catarrh Cream.

A most effoctual remedy for Catarth, Colds in the Head, Difficulty in Breathing, Nose and Throat Troubles . . In Tubes, 1/6 each.

Derry Almanac, 1918

Produced by Oliver Brown Partnership Limited March 2012



Two-bay façade onto Ferryquay Street, five-bay façade to Pump Street, three-and-a-half storey, corner property set at the back edge of the pavement. Double pitched slate roof set at right angles to Ferryquay Street. Painted, smooth rendered façade. Window openings all square headed; all regularly spaced; all with plain moulded surround; with the exception of a single window opening within gable at high level at third floor which has no keystone motif and is round headed. One-over-one, vertical sliding painted timber sash windows throughout. Contemporary shopfront, fascia sign and external roller shutters. Splayed corner entrance to shop. The gabled form suggests late-18th century form and origins. Much altered. Absence of original fabric. Pump Street elevation to left in photograph.

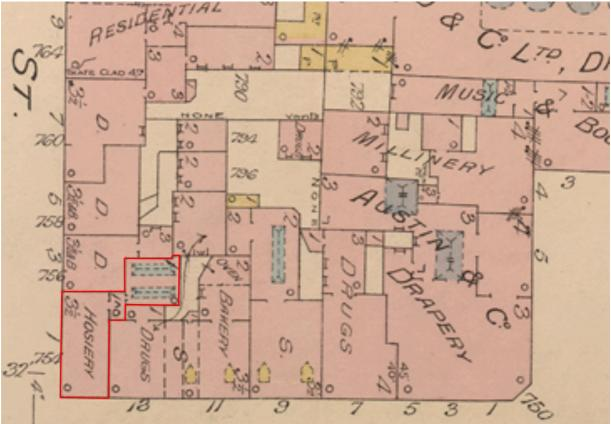
### History

1899 valuation map indicates the building use as hosiery.

### **Owners/Tenants**

15A Ferryquay Street

1876	Christopher Irwin
1879	Christopher Irwin
1884	Christopher Irwin
1889	Samuel Hyndman
1895	Samuel Hyndman
1905	H Carson & Co.
1909	H Carson & Co.
1918	William Semple & Co.
1927	William Semple & Co.
1935	William Semple & Co.
1941	The Scotch Wool & Hosiery Company Ltd
1949	The Scotch Wool & Hosiery Company Ltd
1953	The Scotch Wool & Hosiery Company Ltd
1975	McManus Shoes
2011	Gormley Shoes
1876+1884-195	3 Derry Almanac; 1879 Giveen's Almanac; and others



15A Ferryquay Street, Valuation Map, 1899



15A Ferryquay Street, circa 1935



15A Ferryquay Street, circa 1975

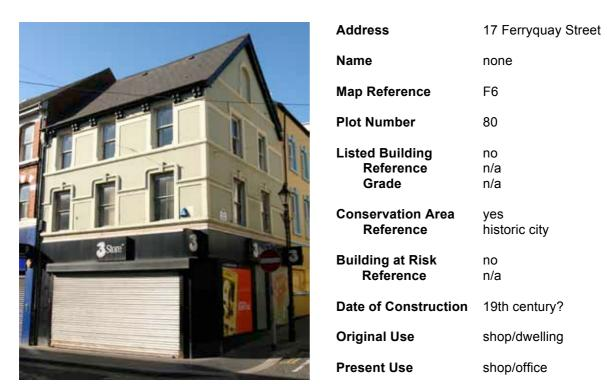
Produced by Oliver Brown Partnership Limited March 2012

# **Archive Articles**





Derry Almanac, 1895



Three-storey, three-bay corner property set at the back edge of the pavements, with elevation to Ferryquay Street, and also with gabled elevation to Pump Street (right-hand side in photograph). Twotone painted render façade above first floor window sill level, and natural slate double pitched roof. Window openings to first and second floors have three windows to Ferryquay Street and two to Pump Street. At first floor level square-headed window openings, with decorative rendered surrounds. At second floor level, at high level just below eaves, seven pairs of decorative brackets. At high level, in gable end to Pump Street, single round-headed window opening (blocked). Moulded band courses. Plain contemporary shopfront, signage and external roller shutters.

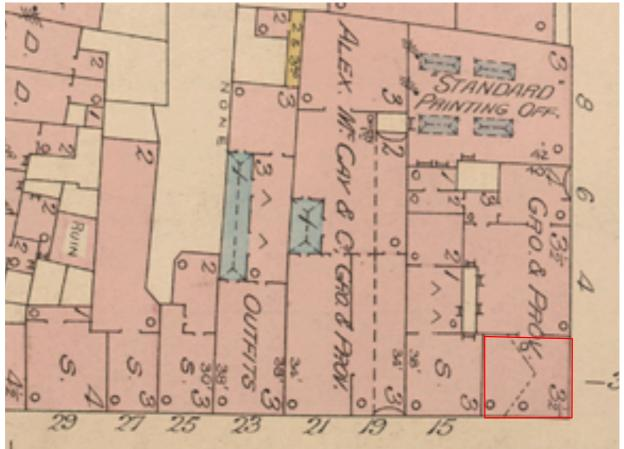
## History

1899 valuation map indicates the building and adjoining building to the rear in Pump Street were occupied by a grocers, the premises at that time included nos.2-4 Pump Street.

## **Owners/Tenants**

1876	Mrs McMillan; Mrs Douglas
1879	Mrs M McMillan, grocer; Elizabeth Douglas
1884	Margaret McMillan
1889	Margaret McMillan
1895	Margaret McMillan
1905	Mrs McMillan & Son
1909	John S McMillan
1918	Household Bazaar Co.
1927	M A & G Thompson
1935	The 50/-Tailor
1941	The 50/-Tailor
1949	The 50/-Tailor
1953	The 50/-Tailor
1975	John Collier, tailoring
2012	3 Store
	3 Derry Almanac; 1879 Giveen's Almanac; and others

Produced by Oliver Brown Partnership Limited March 2012



17 Ferryquay Street, Valuation Map, 1899



17 Ferryquay Street, circa 1935



17 Ferryquay Street, circa 1975

## **Archive Articles**

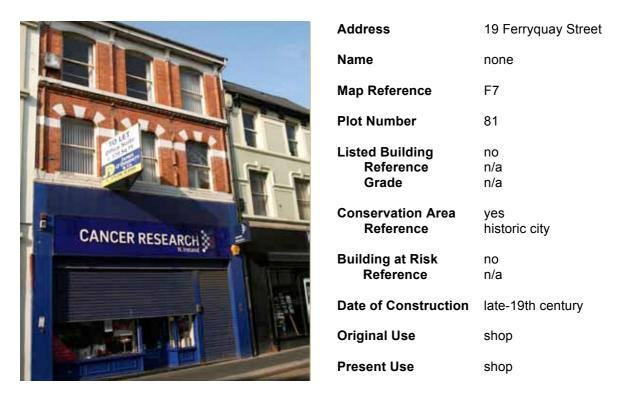




Derry Almanac, 1884



Derry Almanac, 1895



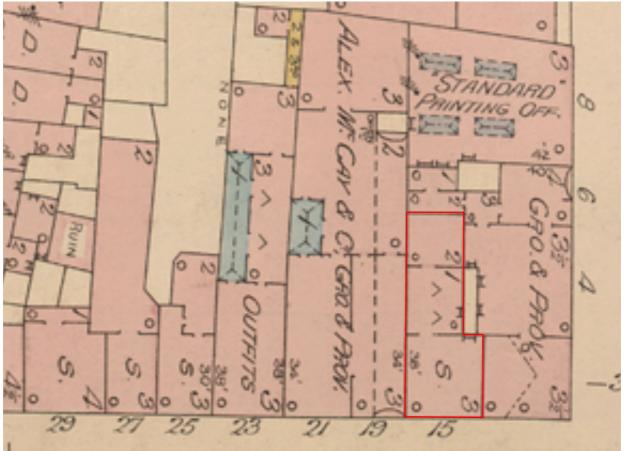
Three-storey, three-bay, mid-terrace property set at the back edge of the pavement with red brick façade above the first floor window sill level. Double-pitched natural slate roof with eaves brackets. Brick piers and metal balustrade above existing eaves removed. Round cornered, flat arched brick heads to first floor windows. Shallow arched window heads at second floor; the windows at second floor also shallow arched. One-over-one painted timber vertical sliding sash windows at first and second floors. Second floor, shallow projecting brick course; giving way to tooth projecting brick course; and sill. Sill painted at second floor and elements at first floor. Plain contemporary shopfront, signage and external roller shutters.

## History

The 1899 valuation indicates that the building was at that time used as a shop. Shoe shop later Jewellers and Charity Shop.

### **Owners/Tenants**

1884John Brown1889George Pollock & Co.1895George Pollock1905George Pollock1909Gordon Bros.1918West & M'Cay1927West & M'Cay1935Tyler & Sons1941Samuels & Co.1953Samuels & Co.2012Cancer Research
---



19 Ferryquay Street, Valuation Map, 1899



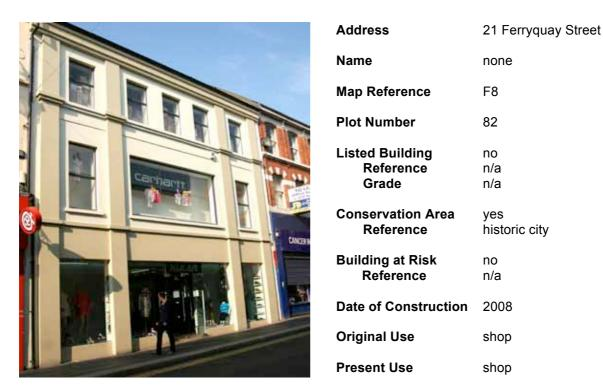
19 Ferryquay Street, circa 1935

## **Archive Article**



Derry Almanac, 1918

Produced by Oliver Brown Partnership Limited March 2012



Five-bay, three-storey, mid-terrace property set at the back edge of the pavement. Double pitched slate roof. Painted, smooth rendered façade. Square headed windows throughout. Large picture window at first floor, in central position. Windows generally one-over-one plastic coated aluminium. Four plain triple height 'pilasters'. String course at top of ground floor but below first floor window sills and string course at second floor sill level. Ground floor, plain contemporary shopfront, external roller shutters.

### History

Previously, two properties which came under single ownership circa 1880. The 1899 valuation map indicates that the building on the site at that time was occupied by Alex McCay & Co. Ltd, Grocers & Provisions, with carriage arch to the right-hand side of the building. During the late 20th century the site was re-developed with a two-storey, flat roofed building set at the back edge of the pavement, with windowless profiled metal cladding above contemporary shopfront and signage. Site re-developed again circa 2008, including refurbishment and alterations to nos. 6-8 Pump Street.

# **Owners/Tenants**

21 Ferryquay Street

1918Alex M'Cay & Co. Ltd1927Alex M'Cay & Co. Ltd1935Alex M'Cay & Co. Ltd1941Alex M'Cay & Co. Ltd1949Alex M'Cay & Co. Ltd1953Alex M'Cay & Co. Ltd2004Kular	1876John Hezlett1879Mrs John Hezlett, milline1884Alexander M'Cay & Co.1889Alexander M'Cay & Co.1895Alexander M'Cay T C1905Alex M'Cay & Co. Ltd1909Alex M'Cay & Co. Ltd1918Alex M'Cay & Co. Ltd
2004Kular2012Kular	1927Alex M'Cay & Co. Ltd1935Alex M'Cay & Co. Ltd1941Alex M'Cay & Co. Ltd1949Alex M'Cay & Co. Ltd

Produced by Oliver Brown Partnership Limited March 2012

### 1876+1884-1953 Derry Almanac; 1879 Giveen's Almanac; and others

### 21\* Ferryquay Street

1876 1879 1884 1895 1905 1909 1918 1927 1935 1941 1949 1953	A. M'Cay & Co., grocers Alexander M'Cay & Co. Alexander M'Cay & Co. Alexander M'Cay T C Alex M'Cay & Co. Ltd Alex M'Cay & Co. Ltd
2012	Kular



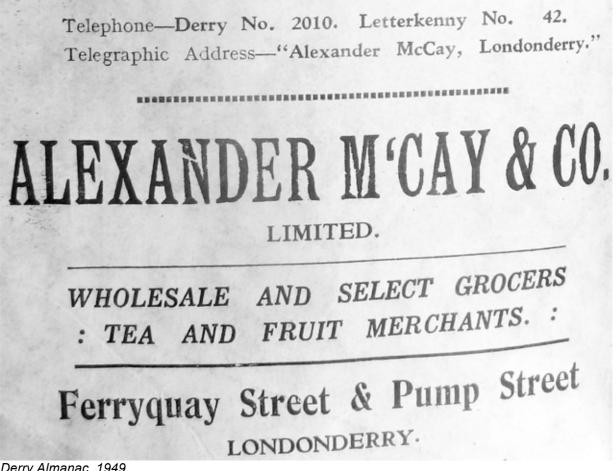
21 Ferryquay Street, Valuation Map, 1899



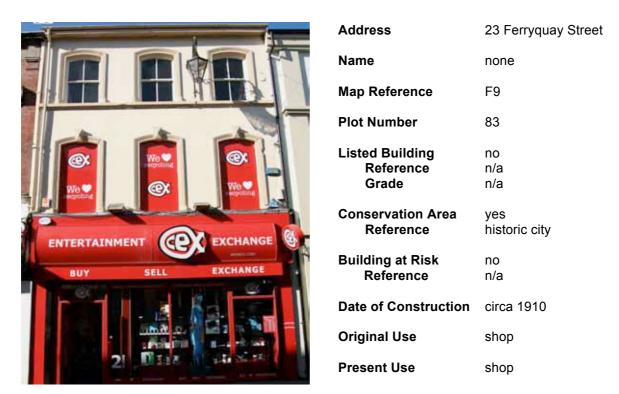


21 Ferryquay Street, circa 2007

# **Archive Articles**



Derry Almanac, 1949



Three-storey, three-bay, mid-terrace property set at the back edge of the pavement. Painted, smooth rendered façade above first floor window sill level and double-pitched slate roof. Shallow arch headed window openings with decorative moulded surrounds on plinths on first and second floors; key stone feature at first floor windows. String course at second floor window sill level. Second floor windows two-over-two, painted timber vertical sliding sash windows. Windows and sills at first floor obscured by signage. Contemporary shopfront and signage at ground floor.

# History

1899 valuation map indicates the premises were used as outfitters, Semple & Thompson City Tailors.

# **Owners/Tenants**

1876	Rea Brothers
1879	Rea Brothers
1884	Rea Brothers
1889	Semple & Thompson
1895	Semple & Thompson
1905	Semple & Thompson
1909	Semple & Thompson
1918	J P Thompson
1927	Brown & Co.
1941	N Goorwitch
1949	N Goorwitch Ltd
1953	N Goorwitch Ltd
2004	House & Home
2012	Entertainment Exchange



23 Ferryquay Street, Valuation Map, 1899



23 Ferryquay Street, circa 1908



23 Ferryquay Street, circa 1915

Produced by Oliver Brown Partnership Limited March 2012



23 Ferryquay Street, circa 2007



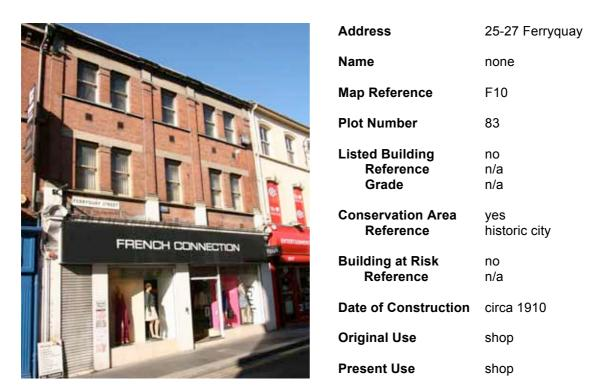
Derry Almanac, 1889



23 Ferryquay Street

Map Reference F9





Three-storey, five-bay, mid-terrace property set at the back edge of the pavement. Red brick façade to first and second floors; this is above ground floor fascia sign. Double pitched natural slate roof. Piers, finials and balustrade at eaves level removed. Four plain brick pilasters. String course at first and second floor window sill levels. Windows at first and second floors all painted timber vertical sliding sash windows. Either side, at ground floor, are two remaining shopfront consoles. Contemporary shopfront, signage and external roller shutters.

# History

1899 valuation map indicates 2no. three-storey, mid-terrace buildings used as shops set at the back edge of the pavement. Both buildings demolished circa 1908, site re-developed; forming two shops at ground floor, circa 1910.

### **Owners/Tenants**

25 Ferryquay Street

1876	John Bell
1879	John Bell, dyer
1884	John Bell
1889	William Faller
1895	William Faller
1905	Irish Remnant Warehouse
1908	demolished
1909	site vacant
1910	site redeveloped
1918	M'Keown & Co.
1927	M'Keown & Co.
1941	M'Keown & Co.
1949	M'Keown & Co.
1953	M'Keown & Co.
2012	French Connection

# 25 Ferryquay Street



25-27 Ferryquay Street, Valuation Map, 1899



25-27 Ferryquay Street, gap site, circa 1908



25-27 Ferryquay Street, circa 1910

Produced by Oliver Brown Partnership Limited March 2012

# **Archive Articles**



Giveen's Almanac, 1879

WATCHES, CLOCKS, & JEWELLERY,

Gold and Silver Alberts, ENGAGEMENT and WEDDING RINGS, KEEPERS, &c.

# WILLIAM FALLER,

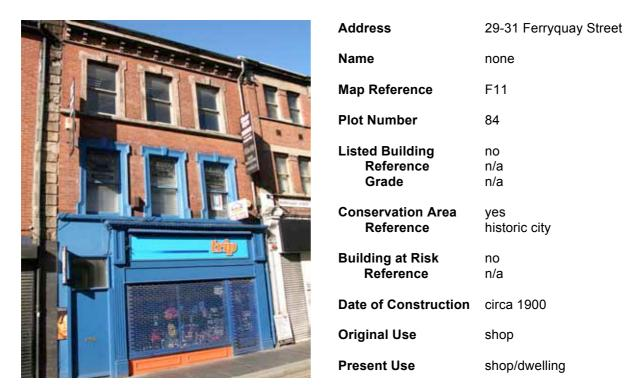
Watchmaker and Jeweller, &c., FERRYQUAY STREET, LONDONDERRY.

WATCHES, CLOCKS, and JEWELLERV of all kinds CLEANED AND REPAIRED on the Shortest Notice. CHARGES VERY MODERATE. Derry Almanac, 1889



EF Charges very Moderate.

Derry Almanac, 1895



Three-storey, three-bay, mid-terrace property set at the back edge of the pavement. Red brick façade above fascia sign; and double pitched natural slate roof. Façade subdivided horizontally by a wide sill course at second floor window sill level, and a narrow sill course at first floor level. Windows on street façade all have decorative mouldings and key stone feature. All windows at first and second floor levels one-over-one, vertical sliding painted timber sash windows. Shopfront with fluted pilasters, stall riser, cornice and console brackets. Plain door to side, square-headed fixed light above. External roller shutters.

# History

1899 valuation map indicates the site is occupied by a four-storey building, set at the back edge of the pavement and being used as a shop on the ground floor, ruin in rear curtilage; site re-developed shortly thereafter, circa 1900, with current three-storey building.

# **Owners/Tenants**

29-31 Ferryquay Street

1876	H & W Cuthbert
1879	H & W Cuthbert, boot & shoe maker
1884	H & W Cuthbert
1889	H & W Cuthbert
1895	H & W Cuthbert
1900	site redeveloped
1905	Andrew Daly; Robert Gylies
1909	Wilson & Co, boot makers; Mrs Brophy, registry office; Robinson & Walsh
1918	Wilson & Co, boot makers; Mrs Brophy, registry office; Robinson & Walsh
1927	Malabar Stores
1941	The Eclipse Wallpaper Co. Ltd; Edward McNulty
1949	Steam Press Coy; Peerless Valet Service; John O'Driscoll
1953	Steam Press Coy; John Coyle; Peerless Valet Service; John O'Driscoll
2012	Trip

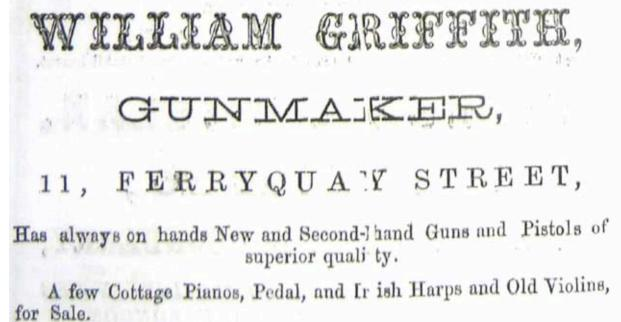


29-31 Ferryquay Street, Valuation Map, 1899

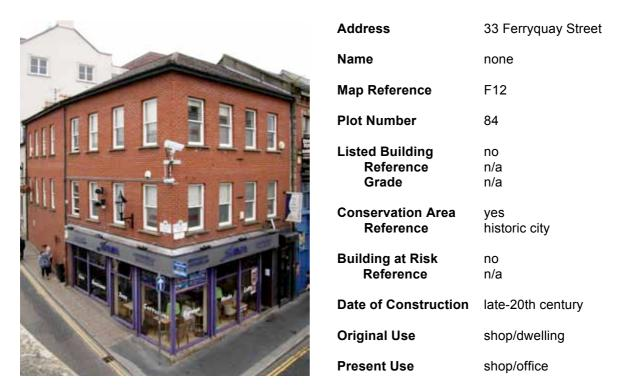


29-31 Ferryquay Street, circa 1910

# **Archive Articles**



Derry Almanac, 1865



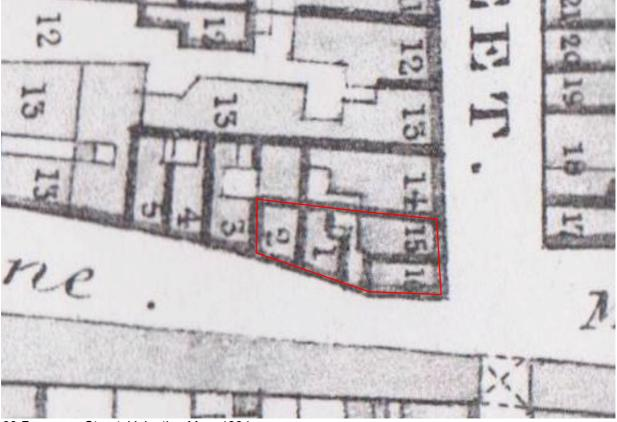
Three-storey, four-bay, eight-bay to Artillery Street, corner property set at the back edge of the pavement. Red brick façade above fascia sign and double pitched hipped slate roof. Windows one-over-one painted timber vertical sliding sash windows. Contemporary shopfront, signage and external roller shutters.

### History

The 1899 valuation survey indicates the site occupied by a pair of narrow, four-and-a-half-storey buildings set at the back edge of the pavement, on the corner with Artillery Street. Brick façades with stone quoins and six-over-six vertical sliding sash windows set in openings of diminishing height, with rendered reveals. Buildings demolished after 1973, circa 1975, including nos.1-2 Artillery Street. Site re-developed circa 1980s.

### **Owners/Tenants**

1876 1879 1884 1889	James D Cooper James D Cooper James D Cooper James D Cooper
1895	James D Cooper
1905	James D Cooper
1909	James D Cooper
1918	James D Cooper
1927	Battisti Bros. Co.
1935	Battisti Bros. Co.
1941	Battisti Bros. Co.
1949	Battisti Bros. Co.
1953	Battisti Bros. Co.
c1975	demolished
2012	Java



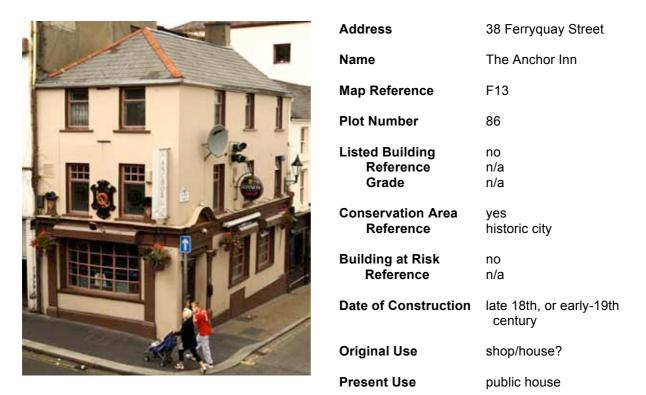
33 Ferryquay Street, Valuation Map, 1834



33 Ferryquay Street, circa 1910

# **Archive Articles**





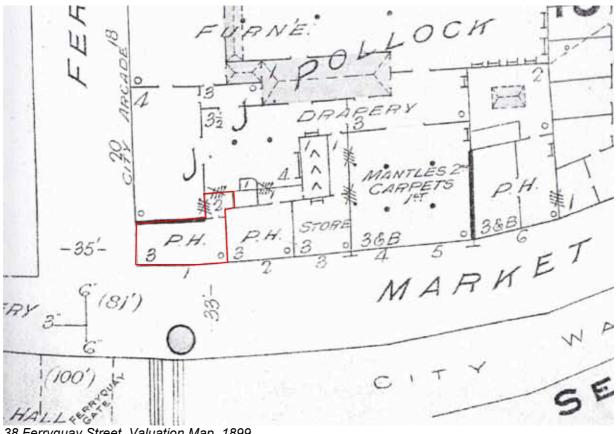
Three-storey, two-bay, with three-bay to Market Street, corner property on Ferryquay St, and Market St, set at the back edge of pavement. (See also the F5 map reference: No.15A Ferryquay St., on corner of Pump Street). Double-pitched, natural slate hipped roof with terracotta hip tiles. Roof pitches currently equal pitch. Rendered chimney over the ridge, not centrally positioned, and located on the gable end adjoining the property next door in Market Street. Painted, smooth rendered façade. Ground floor has plain pilasters on plinths and with ionic capitals. These are set either side of the building's elevation onto Ferryquay Street, and either side of main entrance (off Market Street). The Ferryquay Street elevation has a wide and slightly bowed, multi-paned, window and skirting set between the pilasters and, rising onto the lower part of first floor, two mountings above pilasters, finishing in mini-pediments, swan-neck in form. The entrance, on Market St, is broken pediment, swan's neck in form. Continuous painted fascia and cornice to street frontages. At first floor, six-over-one, top-hung painted timber replacement casement windows, one-over-one casements at second floor. Externally mounted roller shutters. Moulded anchor sign between the two first floor windows on Ferryquay St.

### History

Indicated as a public house on the 1899 valuation map.

### **Owners/Tenants**

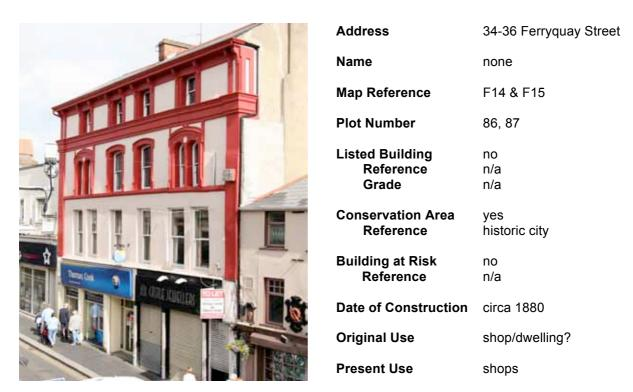
1876	Wm. M'Cormick
1879	W H M'Cormick, publican
1884	John Boyle
1889	John Boyle
1895	John Boyle
1905	Robert Duddy
1909	John Harrigan
1927	William Phillips
1941	Martin Rooney
1949	Thomas Rooney
1953	Thomas Rooney
2012	Anchor Inn
1876+1884-19	53 Derry Almanac; 1879 Giveen's Almanac



38 Ferryquay Street, Valuation Map, 1899



38 Ferryquay Street circa 1973. (Photo courtesy DRD) Shows cellar access (barrels).



Four-storey, four-bay, mid terrace property set at the back edge of the pavement. Painted, smooth rendered façade with decorative mouldings to windows at second and third floors, narrow string course at second floor window sill level and deep moulded string course at third floor sill level. Double pitched natural slate gable roof, bracketed at eaves. Two large brick chimneys centrally positioned over ridge located on end gables. End gables unpainted. Square headed window openings at first and third floors and a mix of shallow arched headed windows and paired round headed windows at second floor. 2no. original shallow rectangular projecting windows, see photograph c1908, at first floor removed. Contemporary shopfronts and signage and with external roller shutters.

# History

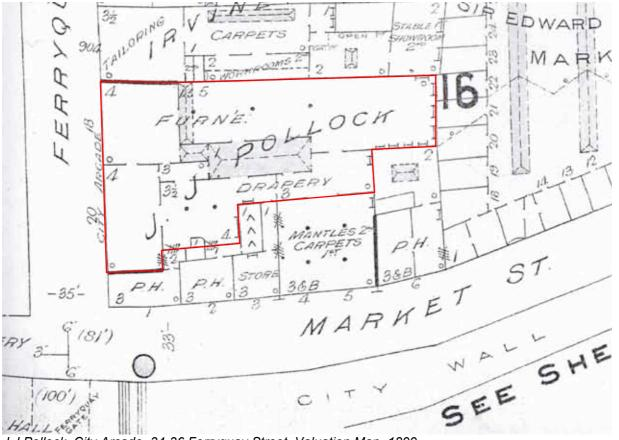
Built circa 1880. Earlier buildings are indicated on the 1873 Ordnance Survey map. The 1899 Valuation Map indicates the present building, named City Arcade, occupied by J J Pollock, Drapers and Home Furnishers. The building extends around the back of no.38 Ferryquay Street to no.2-5 Market Street.

# **Owners/Tenants**

34 Ferryquay Street

1876	J J Pollock & Co.
1879	J J Pollock & Co.
1884	J J Pollock & Co.
1889	J J Pollock & Co.
1895	J J Pollock & Co.
1905	J J Pollock & Co.
1909	J J Pollock & Co.
1918	J J Pollock & Co. Ltd
1927	Montague Burton & Co.
1941	Burton & Co. Ltd
1949	Burton & Co. Ltd
1953	Burton & Co. Ltd
2012	Thomas Cook
1876+1884-195	53 Derry Almanac; 1879 Giveen's Almanac; and others

36 Ferryquay Street



J J Pollock, City Arcade, 34-36 Ferryquay Street, Valuation Map, 1899



34-36 Ferryquay Street, circa 1890



34-36 Ferryquay Street, circa 1908

Produced by Oliver Brown Partnership Limited March 2012



34-36 Ferryquay Street, circa 1935



34-36 Ferryquay Street, circa 1940

Produced by Oliver Brown Partnership Limited March 2012

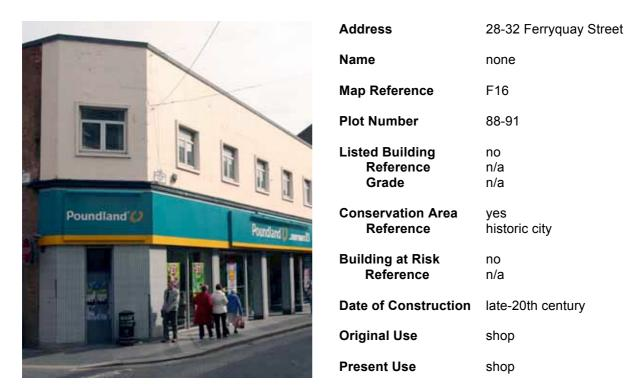


34-36 Ferryquay Street, circa 1955

# **Archive Articles**



Derry Almanac 1889



Two-storey, nine-bay building with splayed corner on to Linenhall Street. Building set at the back edge of the pavement with rendered façade above shopfront fascia and brick façade to Linenhall Street. Flat roof concealed behind low parapet wall. Square first floor window openings regularly spaced, UPVC casement windows. Contemporary shopfront with deep fascia.

# History

Previously occupied; site of four mid to late-Victorian, four and three-and-a-half storey, buildings set at the back edge of the pavement; also three, two-and-a-half storey and single storey buildings to rear, formerly nos.2-4 Linenhall Street. 1899 valuation map indicates nos. 28-30 were occupied by Irvine & Co. with hosiery, tailoring, carpet departments; showrooms and workrooms to rear; rear courtyard with stabling accessed from Linenhall Street. No.32, part of City Arcade occupied by J J Pollock, furniture until circa 1920, later occupied by F W Woolworth & Co. and redeveloped with purpose built store for F W Woolworth & Co. circa 1950s.

# **Owners/Tenants**

28 Ferryquay Street

1876	T & J Irvine
1879	Irvine & Co. drapers
1884	Irvine & Co.
1889	Irvine & Co.
1895	Irvine & Co.
1905	Irvine & Co.
1909	Irvine & Co. Ltd
1918	Irvine & Co. Ltd
1927	Irvine & Co. Ltd
1941	Irvine & Co. Ltd
1949	Irvine & Co. Ltd
1953	Irvine & Co. Ltd
1953	Irvine & Co. Ltd
2008	Woolworth's

#### 2012 Poundland

1876+1884-1953 Derry Almanac; 1879 Giveen's Almanac; and others.

#### 30 Ferryquay Street

1876 1879	Rebecca Nelis R Nelis, bookbinder
1884	William & John Nelis
1889	William & John Nelis
1895	John Nelis & Co.
1905	John Nelis & Co.
1909	John Nelis & Co.
1918	John Nelis & Co.
1927	John Nelis & Co.
1941	Irvine & Co. Ltd
1949	Irvine & Co. Ltd
1953	Irvine & Co. Ltd
2008	Woolworth's
2012	Poundland

1876+1884-1953 Derry Almanac; 1879 Giveen's Almanac; and others.

#### 32 Ferryquay Street

1876+1884-1953 Derry Almanac; 1879 Giveen's Almanac; and others.

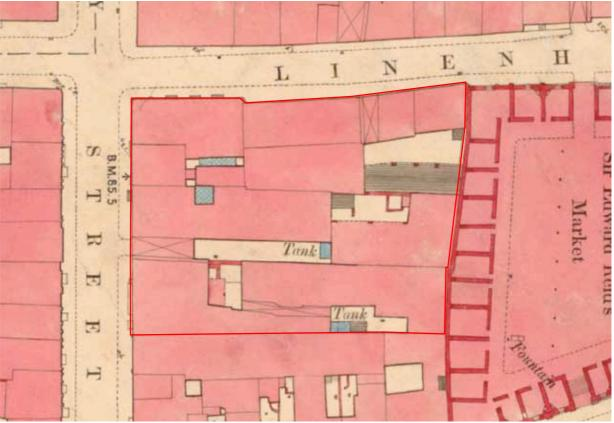
#### 32\* Ferryquay Street

1871	Mathew J Alexander The Old Ferryquay Street Bakery
1876	James Johnston
1879	James Johnston, baker
1884	James Johnston
1889	James Johnston
1895	J J Pollock & Co.
1905	J J Pollock & Co.
1909	J J Pollock & Co.
1918	J J Pollock & Co. Ltd
1927	F W Woolworth & Co. Ltd
1941	F W Woolworth & Co. Ltd
1949	F W Woolworth & Co. Ltd
1953	F W Woolworth & Co. Ltd

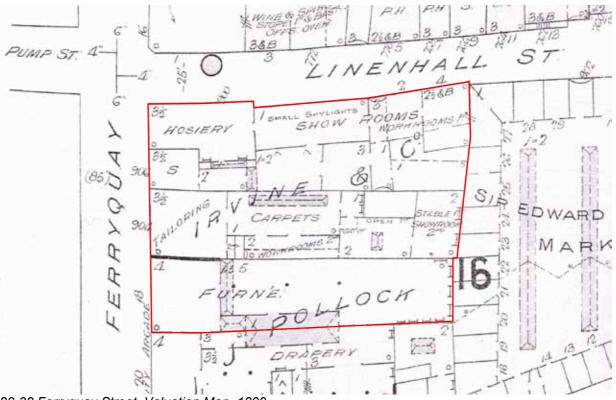
2008Woolworth's2012Superdrug

1876+1884-1953 Derry Almanac; 1879 Giveen's Almanac; and others.

# **Archive Maps**



28-32 Ferryquay Street, Ordnance Survey map, 1873




28-32 Ferryquay Street, Valuation Map, 1899

# **Archive Images**




32 Ferryquay Street, Derry Almanac, 1871



32 Ferryquay Street, circa 1890



28-32 Ferryquay Street, circa 1890



28-32 Ferryquay Street, circa 1908

Produced by Oliver Brown Partnership Limited March 2012



28-32 Ferryquay Street, circa 1935




28-32 Ferryquay Street, circa 1935

Produced by Oliver Brown Partnership Limited March 2012




Irvine's & Co., 28 Ferryquay Street and 2-4 Linenhall Street, circa 1935




28-32 Ferryquay Street, circa 1940

Produced by Oliver Brown Partnership Limited March 2012

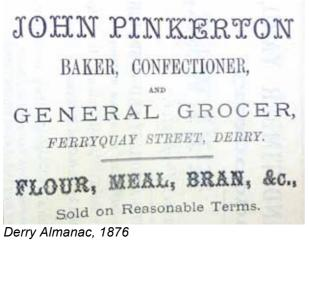


28-32 Ferryquay Street, circa 1955

# **Archive Articles**




Derry Almanac, 1871





Produced by Oliver Brown Partnership Limited March 2012



Address	2-26 Ferryquay Street
Name	Richmond Centre
Map Reference	F17
Plot Number	118-122
Listed Building Reference Grade	no n/a n/a
Conservation Area Reference	yes historic city
Building at Risk Reference	no n/a
Date of Construction	1983
Original Use	shops/office
Present Use	shops/office

# Description

Extensive and harmful 1980's redevelopment of area bounded by Shipquay Street; Richmond Street; Linenhall Street; Ferryquay Street; and The Diamond. Building designed by Keppie Henderson and Partners, completed 1983. Three-storey, pre-cast concrete panels, with vertical emphasis. Metal window units, splayed external corners, flat roof. Generally retail at ground floor, office accommodation on upper floors.

#### History

Site cleared early 1980s for redevelopment. The site is bounded by Ferryquay Street, Linenhall Street, Richmond Street, Shipquay Street and The Diamond.

#### **Owners/Tenants**

2 Ferryquay Street

1876	Androw Domooy
	Andrew Ramsey
1879	Andrew Ramsey, watchmaker
1884	Andrew Ramsey
1889	Andrew Ramsey
1895	Richard A Austin
1899	Austin's Medical Hall, dispensing chemist
1905	Austin's Medical Hall
1909	Austin's Medical Hall
1918	Austin's Medical Hall
1927	Austin's Medical Hall
1941	Austin's Medical Hall
1949	Austin's Medical Hall, Edward Steenson
1953	Austin's Medical Hall, Edward Steenson
1983	Richmond Centre, multiple tenants
2012	Richmond Centre, multiple tenants

1876+1884-1953 Derry Almanac; 1879 Giveen's Almanac; and others.

#### 4 Ferryquay Street

'1904. Architect: R E Buchanan. This is an interesting, well modelled façade, which would be much improved by careful decoration. It has an interesting hanging sign which formerly illustrated a coffee machine. The ground floor is much mutilated.'

Historic Buildings in and near the City of Derry, Ulster Architectural Heritage Society, 1970

Andrew Rosborough

- 1879 A Rosborough, grocer
- 1884 Andrew Rosborough
- 1889 Andrew Rosborough
- 1895 Rosborough & Co.
- 1905 Rosborough & Co.; The City Restaurant, Miss Wright
- 1909 Rosborough & Co.; The City Restaurant, Miss Wright
- 1918 Rosborough & Co.; The City Restaurant, Mrs Madill
- 1927 Rosborough & Co.; The City Restaurant, Mrs Madill
- 1941 Rosborough & Co.; The City Restaurant, Mrs Madill
- 1949 Rosborough & Co.; The City Restaurant, Mrs Madill
- 1953 Rosborough & Co.; The City Restaurant; Mrs H O'Bryan; Nor. West. F'ball Assoc.
- 1983Richmond Centre, multiple tenants
- 2012 Richmond Centre, multiple tenants

1876+1884-1953 Derry Almanac; 1879 Giveen's Almanac; and others.

#### 6 Ferryquay Street

1876	Robert Barnhill
1879	Robert Barnhill
1884	Robert Barnhill
1889	Boyd & Orr
1895	Robert Orr
1905	Robert Orr
1909	Robert Orr
1918	The Home & Colonial Stores
1927	The Home & Colonial Stores
1941	The Home & Colonial Stores
1949	The Home & Colonial Stores
1953	The Home & Colonial Stores
1983	Richmond Centre, multiple tenants
0040	Diskussed Constant moulting to some

2012 Richmond Centre, multiple tenants

1876+1884-1953 Derry Almanac; 1879 Giveen's Almanac; and others.

# 6\* Ferryquay Street

1876 1879	Robert Barnhill Robert Barnhill, boot & shoemaker
1884	John Miller
1889	James Kempston
1895	Singer Machine Co.
1905	Robert Orr
1909	Robert Orr
1918	The Home & Colonial Stores
1927	The Home & Colonial Stores
1941	The Home & Colonial Stores
1949	The Home & Colonial Stores
1953	The Home & Colonial Stores

1983Richmond Centre, multiple tenants2012Richmond Centre, multiple tenants

1876+1884-1953 Derry Almanac; 1879 Giveen's Almanac; and others.

# 8 Ferryquay Street

1876+1884-1953 Derry Almanac; 1879 Giveen's Almanac; and others.

# 8\* Ferryquay Street

1876	Doherty & Co.
1879	P Breslin, tobacconist
1884	P Breslin
1889	P Breslin
1895	P Breslin
1905	P Breslin
1909	P Breslin
1918	A Bell & Sons
1927	A Bell & Sons
1935	A Bell & Sons
1941	A Bell & Sons, Charles M'Carrick
1949	Thompson's Dye Works
1953	Thompson's Dye Works, Charles M'Carrick
1983	Richmond Centre, multiple tenants
2012	Richmond Centre, multiple tenants

1876+1884-1953 Derry Almanac; 1879 Giveen's Almanac; and others.

## 10 Ferryquay Street

1876	John Talbot & Co.
1010	

- 1879 John Talbot & Co., draper
- 1884 John Talbot & Co.
- 1889 John Talbot & Co.
- 1895 Thomas Gilchrist & Co., draper
- 1899 Thomas Gilchrist & Co., draper
- 1909 Hegan & Parke
- 1918 Parkhill & Co.
- 1927 J Moore & Co.?
- 1941 Maypole Dairy Stores
- 1949 Maypole Dairy Stores

1953	Maypole Dairy Stores
1983	Richmond Centre, multiple tenants
2012	Richmond Centre, multiple tenants

1876+1884-1953 Derry Almanac; 1879 Giveen's Almanac; and others.

#### 12 Ferryquay Street

1876	John Talbot & Co.
10/0	JUIIT TAIDUL & CU.
1879	John Talbot & Co., draper
1884	John Talbot & Co.
1889	John Talbot & Co.
1895	Thomas Gilchrist & Co., draper
1899	Thomas Gilchrist & Co., draper
1918	Parkhill & Co.
1927	J Moore & Co.?
1941	vacant
1949	Londonderry Boys Club
1953	Londonderry Boys Club
1983	Richmond Centre, multiple tenants

2012 Richmond Centre, multiple tenants

1876+1884-1953 Derry Almanac; 1879 Giveen's Almanac; and others.

#### 14 Ferryquay Street

1876 1879	John Talbot & Co. John Talbot & Co., draper
1884	John Talbot & Co.
1889	John Talbot & Co.
1895	Thomas Gilchrist & Co., draper
1899	Thomas Gilchrist & Co., draper
1905	H Johnston
1909	H Johnston
1918	H Johnston
1927	H Johnston
1941	Johnston Umbrellas
1949	Johnston Umbrellas Ltd; The Coffee House, Sara Joyce
1953	Johnston Umbrellas Ltd; The Coffee House, Sara Joyce
1983	Richmond Centre, multiple tenants
2012	Richmond Centre, multiple tenants

1876+1884-1953 Derry Almanac; 1879 Giveen's Almanac; and others.

## 16 Ferryquay Street

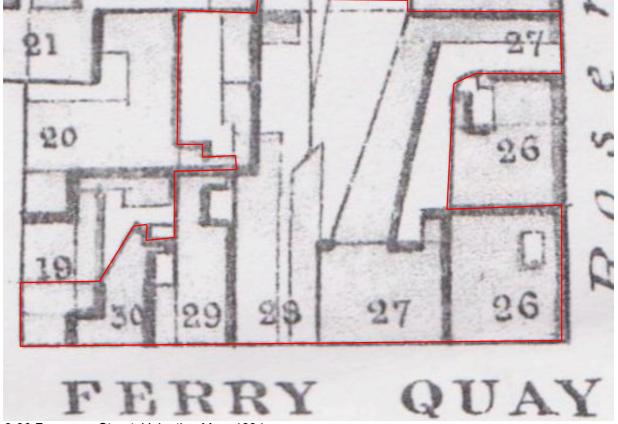
1876 John Talbot & Co.	
------------------------	--

- 1879 John Talbot & Co., draper
- 1884 John Talbot & Co.
- 1889John Talbot & Co.
- 1895 Thomas Gilchrist & Co., draper
- 1899 Thomas Gilchrist & Co., draper
- 1905 Samuel Hyndman
- 1909 Samuel Hyndman
- 1918 Samuel Hyndman
- 1927 Samuel Hyndman
- 1941 Weaver to Wearer Ltd

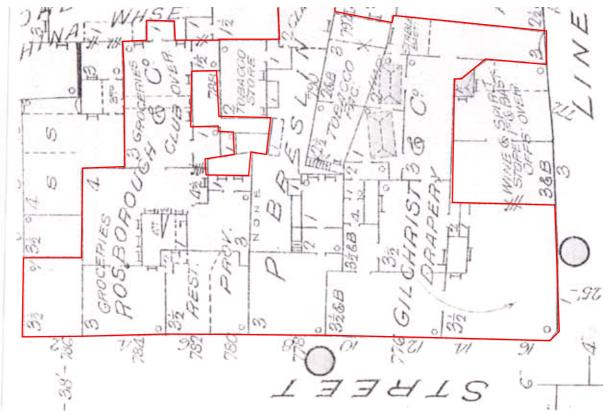
- 1949Weaver to Wearer Ltd
- 1953Weaver to Wearer Ltd
- 1983
   Richmond Centre, multiple tenants
- 2012 Richmond Centre, multiple tenants

1876+1884-1953 Derry Almanac; 1879 Giveen's Almanac; and others.

# **Archive Maps**



2-26 Ferryquay Street, Valuation Map, 1834

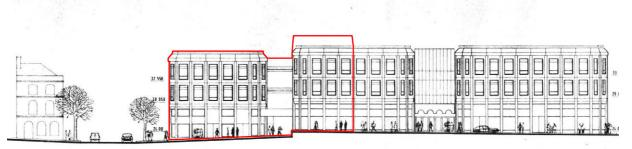


2-26 Ferryquay Street, Valuation Map, 1899

# Archive Drawings




Richmond Centre, Diamond and Shipquay Street Elevation, Keppie Henderson and Partners, 1980




Richmond Centre, Diamond and Ferryquay Street Elevation, Keppie Henderson and Partners, 1980

# **Archive Images**



2-26 Ferryquay Street, circa 1885



2-26 Ferryquay Street, circa 1900





2-26 Ferryquay Street, circa 1904



2-26 Ferryquay Street, circa 1910



2-26 Ferryquay Street, circa 1973 (photo courtesy of DRD)



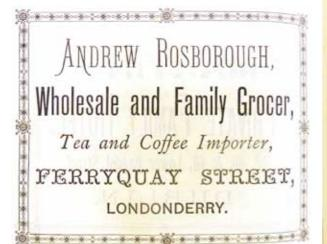
12-26 Ferryquay Street, circa 1973 (photo courtesy of DRD)

# **Archive Advertisements**

MILLIER'S TOBACCO & CIGAR DEPOT, 10. FERRYQUAY STREET, LONDONDERRY. A MOST CHOICE AND SUPERIOR STOCK OF Meerschaum, Briar, & other Fancy Pipes, &c. BRITISH and FOREIGN CIGARS of the Finest Brands. MANILLA AND INDIAN CHEROOTS. TURHIBH, ALGERIAN, and ORIENTAL CIGARETTES and TOBACCOS always in Stock. GENT'S WALKING STICKS, LATEST STYLES IRISH BLACKTHORNS. MEERSCHAUM and other PIPES Mounted and Repaired. & CHARGES MODERATE. Derry Almanac, 1885

BOYD & ORR, Fancy Bread Bakers, Cooks and Confectioners, 6, FERRYQUAY STREET, LONDONDERRY. DINING, TEA, & COFFEE ROOMS Open Daily. SOIREES, BALLS, &c., Supplied on Moderate Terms.

Derry Almanac, 1889



Derry Almanac, 1889

# ROSBOROUGH & CO., Tea Importers,

COFFEE ROASTERS,

Wholesale and Family Grocers,


LONDONDERRY and OMAGH. Derry Almanac, 1895

GILCHRIST & CO. Concessors to Talbot & Co.), General Drapers AND HOUSE FURNISHERS, Merchant Tailors AND OUTFITERS.

BOOTS Nº SHOES.

Ferryquay Street & Linenhall Street LONDONDERRY.

Derry Almanac, 1895





Bedsteads and Bedding.

Prams, &c.

March 2012





CABINETMAKERS and\_\_\_\_\_

ANTIQUE FURNITURE DEALERS, Eic.

# 10 FERRYQUAY STREET LONDONDERRY

PHONE 3445 Derry Almanac, 1953

Derry Almanac, 1927

