Bellerena House & Estate										
Built										
Post-medieval Country House										
, I						ndonderry	/ BT49			
·				OHZ						
Townland				Duncrun						
Parish Tamlaghtard/Magilligan										
LCA				Magilligan						
ITM Coordinates 266389;429885 NG Coordinates C6638929885										
 										
Excellent										
Private (com	merci	al ca	tegory)							
	1010000000	NAME OF THE OWNER	NAME OF TAXABLE PARTY.							
ID HB Num	Council	Ward	Construction Date	Туре	Address	Fransferred	Second Survey	Original		
5733 HB02/09/002	02	09			BELLARENA HOUSE BELLARENA LIMAVADY ** See General Comments **	True	Not_Allocated	A		
11100 HBGZ/09/00Z A	02	09		Country House	Bellarena House Seacoast Road Limavady Co Londonderry 8T49 OHZ	True	A	A		
11101 HB02/09/002	02	09	11	Outbuildings	Courtyard Buildings Bellarena House 248 Seacoast Road Limavedy Co.Londonderry 8749 0HZ	True	81	A		
11102 HB02/09/002		09	8	Outbuildings	Estate Outbuildings, Bellerena House, 248 Seaccast Road Limevady Co Londonderry 8749 CHZ	True	81	A		
11103 HB92/09/002	02	09	9	Ice House	Ice House Bellarena House 248 Seacoast Road Limavady Co Londonderry 8749 OHZ	True	91	A		
6807 HBQ2/09/002	02	09	15	Gates/ Screens/ Lodges	East Gate Lodge, Bellarena House 248 Seacoast Road Bellarena Limavady Co Londonderry 8749 OHZ	True	81	81		
The house is central projectoreys high each. Above two Georgia coursed base running more Above there does not retis crowned with frieze and consider of the confilaster on each of the	s a tripecting with the en sashalt teruldings is a lourn rowith plornice sidouble either	door wo t entra n wirr mina s rise w pl und ain f f ssteps enti	ile structurway set in all Georgiance porchadows on atted with personal structure and structure and structure structure and structure doo	re. The mn a semi-can sash withere is a either side olain and the centrate one parapof the built moderate slightly to rs. The side	ain facade, facing south, is circular sandstone porch windows on either side. The an ill proportioned wide Vere with nine panes each. The chamfered quoins. A sands al venetian window to for set which stops at either sideling. The semi-circular por ly projecting cornice with le rest on single ¾ engaged I le windows of the Venetian ice above. A semi-circular	s five bar with side sashes a enetian walls stone com m an op le of the rch in ass ow parap onic colu n ensem architra	ys wide w windows, re of 12 p window. I are of roi rnice with pen pedir pedimen hlar sands pet above umns on e	vith a , two panes t has ughly n two ment. t and stone . The either a flat s the		
	Built Post-medieval OS 6-inch map Townland Parish LCA ITM Coordinat A listing (Hou Excellent Private (com Townland Parish LCA ITM Coordinat A listing (Hou Excellent Private (com Townland Exterior Des The house is central project of the coursed base running more above there does not ret is crowned we frieze and coursed base running more above there does not ret is crowned we frieze and coursed base running more above there does not ret is crowned we frieze and coursed base running more above there does not ret is crowned we frieze and coursed base running more above there does not ret is crowned we frieze and coursed base running more above there does not ret is crowned we frieze and coursed base running more above there does not ret is crowned we frieze and coursed base running more above there does not ret is crowned we frieze and coursed base running more above there does not ret is crowned we frieze and coursed base running more above there does not ret is crowned we frieze and coursed base running more above there does not ret is crowned we frieze and coursed base running more above there does not ret is crowned we frieze and coursed base running more above there does not ret is crowned we frieze and coursed base running more above there does not ret is crowned we frieze and coursed base running more above there are also running more are also running more above there are also running more are also runni	Built Post-medieval Count OS 6-inch map sheet Townland Parish LCA ITM Coordinates NG Coordinates A listing (House) pl Excellent Private (commerci 10 110 110 110 110 110 110 11	Built Post-medieval Country Ho OS 6-inch map sheet Townland Parish LCA ITM Coordinates NG Coordinates A listing (House) plus B Excellent Private (commercial car DD HB Num Council Ward ID ID 5733 1802/09/002 02 09 11101 1903/09/002 02 09 11102 1903/09/002 02 09 11101 1903/09/002 02 09 11101 1903/09/002 02 09 11101 1903/09/002 02 09 11101 1903/09/002 02 09 11101 1903/09/002 02 09 11101 1903/09/002 02 09 11101 1903/09/002 02 09 11102 1903/09/002 02 09 11101 1903/09/002 02 09 11101 1903/09/002 02 09 11101 1903/09/002 02 09 11101 1903/09/002 02 09 11101 1903/09/002 02 09 11101 1903/09/002 02 09 11101 1903/09/002 02 09 11102 1903/09/002 02 09 11101 1903/09/002 02 09 11101 1903/09/002 02 09 11101 1903/09/002 02 09 11102 1903/09/002 02 09 11101 1903/09/002 02 09 11101 1903/09/002 02 09 11101 1903/09/002 02 09 11102 1903/09/002 02 09 11101 1903/09/002 02 09 11101 1903/09/002 02 09 11101 1903/09/002 02 09 11102 1903/09/002 02 09 11101 1903/09/002 02 09 11101 1903/09/002 02 09 11101 1903/09/002 02 09 11102 1903/09/002 02 09 11101 1903/09/002 02 09 11101 1903/09/002 02 09 11101 1903/09/002 02 09 11101 1903/09/002 02 09 11101 1903/09/002 02 09 11101 1903/09/002 02 09 11101 1903/09/002 02 09 11102 1903/09/002 02 09 11101 1903/09/002 02 09 11101 1903/09/002 02 09 11101 1903/09/002 02 09 11102 1903/09/002 02 09 11102 1903/09/002 02 09 11101 1903/09/002 02 09 11102 1903/09/002 02 09 11102 1903/09/002 02 09 11102 1903/09/002 02 09 11102 1903/09/002 02 09 11102 1903/09/002 02 09 11102 1903/09/002 02 09 11102 1903/09/002 02 09 11102 1903/09/002 02 09 11102 1903/09/002 02 09 11102	Built Post-medieval Country House OS 6-inch map sheet Bell OH Townland Dur Parish Tar LCA ITM Coordinates A listing (House) plus B1 status for Excellent Private (commercial category) DHB Num Council Ward Excellent Private (commercial category)	Built Post-medieval Country House OS 6-inch map sheet Bellarena Ho OHZ Townland Duncrun Parish Tamlaghtard, LCA Magilligan ITM Coordinates 266389;4298 NG Coordinates C663892988: A listing (House) plus B1 status for assoc str Excellent Private (commercial category) Description And Setting: HB09/09 The house is a triple pile structure. The magentary high with two tall Georgian sash weach. Above the entrance porch there is a two Georgian sash windows on either side coursed basalt terminated with plain and running mouldings rises above the central Above there is a low plain sandstone paragedoes not return round the sides of the buil is crowned with plain frieze and moderate frieze and cornice steps forward slightly to side of the double entrance doors. The sic pilaster on either side with frieze and cornice steps forward slightly to side of the double entrance doors. The sic pilaster on either side with frieze and cornice steps forward slightly to side of the double entrance doors. The sic pilaster on either side with frieze and cornice steps forward slightly to side of the double entrance doors. The sic pilaster on either side with frieze and cornice steps forward slightly to side of the double entrance doors. The sic pilaster on either side with frieze and cornice steps forward slightly to side of the double entrance doors. The sic pilaster on either side with frieze and cornice steps forward slightly to side of the double entrance doors. The sic pilaster on either side with frieze and cornice steps forward slightly to side of the double entrance doors. The sic pilaster on either side with frieze and cornice steps forward slightly to side of the double entrance doors.	Built Post-medieval Country House OS 6-inch map sheet Bellarena House Seacoast Road Limavaco OHZ Townland Duncrun Parish Tamlaghtard/Magilligan ITM Coordinates 266389;429885 NG Coordinates C6638929885 A listing (House) plus B1 status for assoc structures Excellent Private (commercial category) Description And Setting: Type Address Bellarena House Seacoast Road Limavaco Country House Country House 1100 HB Num Council Ward Construction 1100 HB Num Council Ward Construction 1100 HB Num Country House Country House Country House 11101 HB Num Council Ward Construction 11101 HB Num Council Ward Construction 11101 HB Num Country House Country House Country House 11101 HB Num Country House Cou	Built Post-medieval Country House OS 6-inch map sheet Bellarena House Seacoast Road Limavady Co Lor OHZ Townland Duncrun Parish Tamlaghtard/Magilligan LCA Magilligan ITM Coordinates C66389;429885 NG Coordinates A listing (House) plus B1 status for assoc structures Excellent Private (commercial category) D HIB Num Country House Bellarena House Seacoast Road Limavady Co Lor Magilligan Townland Address: Townland T	Built Post-medieval Country House OS 6-inch map sheet Bellarena House Seacoast Road Limavady Co Londondern OHZ Townland Duncrun Parish Tamlaghtard/Magilligan LCA Magilligan ITM Coordinates C66389;429885 NG Coordinates C66389;29885 A listing (House) plus B1 status for assoc structures Excellent Private (commercial category) District		

first floor and rises through two floors. The north pile has three floors throughout. Headroom is achieved in this pile by the introduction of square headed dormers. The windows on the east and west facades are similar to the front except that those of the library are taller with 15 panes and have segmental heads. The coursed basalt stonework is used on all facades and on the rear. The five bay width is contained by similar sandstone quoins as the front and the west wing. This is not so defined, but it does have the sandstone cornice which disappears on the west and south of the wing. From the west it is easy to discern the triple pile roofs with the two valleys and the hips. The front pile is wider than the others and the west wing a little narrower. On the east side the slated roof is returned in one plane not displaying the individual hips giving a heavy appearance as the pitch is at least 30º and the ridge line of the south front is maintained. The east facade is presently screened with scaffolding and netting. On the west side between the wing and the library there is a small projecting block, which contains toilets on ground and first floor and an exit door. Fortunately the dark basalt helps to blur the number of black downpipes. On the roofs there are numerous chimneys some in ashlar stonework, others smooth rendered. Those on the south front are symmetrically arranged on either side of the staircase hall. The north facade is asymmetrical because of the three bay wing nevertheless the original block here is only four bays wide and there are two back doors in each end bay. The difference in ridge line can also be observed here. The whole house has been completely restored and renovated in the last five years and subtle changes have been made, the roofs being one. These have been completely re-slated and most likely the roof timbers altered. Ridges and hips are in lead and slates are grey throughout. The complex consists of a number of parts first the house, second the rear courtyard with enclosing outbuildings including the splendid two storey gateway edifice opposite the house with its five segmental brick arches, the centre one being the access and above a white wood clad clock pedestal crowned with a copper clad steeple, third, an L-shaped byre and boiler block, ice house a little removed from the courtyard, fourth the landscaped lawns reaching to the River Roe, the walled garden, main avenue, gates and principal gate lodge. The latter is listed separately. The house is set in flat terrain on the banks of the river Roe and has a long sweeping avenue approach from the east and the Seacoast Road. In front of the house and to both sides wide expanses of flat smooth pacifying lawns handsomely planted with trees and shrubs in variety. The size of the estate has been greatly reduced and what is retained is in the main pleasure gardens. In the rear courtyard there is a small pond with fountain and some planting. The two storey range of buildings to the west was the oldest but has recently been completely rebuilt. All the outbuilding roofs have been re-slated and timbers renewed where necessary. Likewise the clock tower and steeple. (See HB02/09/002B). The barn, boiler and byre block likewise too (see HB02/09/002C). At the western extremity of the complex is a brick built ice house with brick domed interior and at the apex the hatch that once received the ice(See HB02/09/002D). The whole has been given a new lease of life by the new owner. (The main gate house still part of the estate is recorded in HB02/09/002E.) Other buildings, formerly part of the estate, are described in records: HB02/09/040 (Tower, racecourse plantation); HB02/09/004 (Gate house, Scotstown Road); HB02/09/005 (Plantation Lodge, Seacoast Road).

Architects

Lanyon, Charles

Architectural Interest

A. Style B. Proportion C. Ornamentation D. Plan Form E. Spatial Organisation H+. Alterations enhancing the building H-. Alterations detracting from building I. Quality and survival of Interior J. Setting

Historic Interest

V. Historical Association/Authorship W. National/International Interest X. Local Interest Y. Social Importance

Evaluation

A fine example of a late Georgian country house architecture and early Victorian additions by Charles Lanyon set in complimentary landscape on a historic site.

HB002/09/002B Courtyard Buildings West Range, North Range, East Range (1840 - 1859)

HB02/09/002 C Estate Outbuildings. Former salmon factory, boiler house and byres, and walls enclosing courtyard. (1780 – 1799)

Exterior Description And Setting

This range of buildings formed a courtyard located some 50 metres west of the main complex and formerly contained four ranges of buildings of which only two now remain, that on the south west and north west. The courtyard is a sunken area bound by the existing buildings and low stone walls. The south west range consists of three bay long three storey high basalt built stone building with a two storey return. From the three storey part, a 1&½ storey byre block continues in line to complete the range on that side of the courtyard. As the roadway approaches the south east gable of the three storey part it goes up an incline and a bridge is formed to give access to segmental arched double doorway to the first floor. Above this doorway two windows light the roofspace and the gable terminates in a pedimented bellcote. Windows and door openings are formed in cut red brickwork. Basalt is roughly squared and coursed. Roof slated. The opening under the bridge is a segmental with sandstone voussoirs. At ground floor fronting onto the courtyard there are two single wooden doors with small fixed nine pane windows. The two storey return has tall three centre arched openings on two sides, two of which on the gable have been built up and at the corner between these openings a massive buttress rising to first floor level. Above these large openings two casement windows on the south east side. The slated roof is hipped and on the north west side there is a tall red brick factory chimney. The 1&½ storey byre continues for six bays and then turns at right angles to form another side of the grassed courtyard and is nine bays long. The wall construction and the openings are similar to that to the three storey block. The central bay has a slight break front with brick pediment which is the exterior wall of a dovecote. The return range continues to the south east to form two storey two dwellings in similar construction but having 12 ground floor sash windows and first nine pane sliding sash windows. Each dwelling has a redbrick chimney. Formerly the grass courtyard was enclosed with building ranges and was originally cobbled.

HB02/09/002 D Ice House (1800 - 1819)

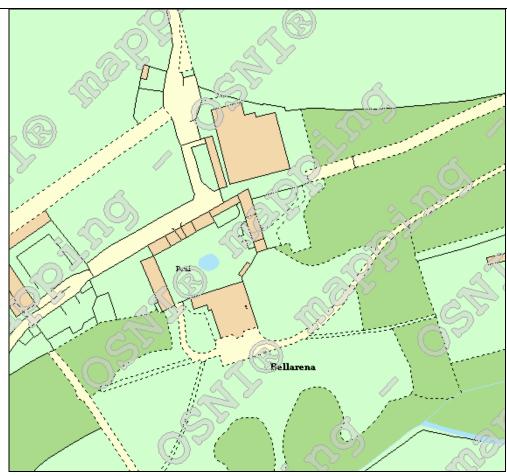
Exterior Description And Setting

Entrance consists of trabeated pedestrian doorway, built of red hand made brick leading to a passageway to the ice house chamber. This entrance is partially concealed with grassy bank with random rubble basalt wall passing over the top beyond which and below ground is the ice house structure. Access is gained to the entrance from the roadway leading to the barn (see HB02/09/002C). An ice house of interesting brick dome construction of early 19th century and illustrative of the range of building types necessary in the running of a large country estate.

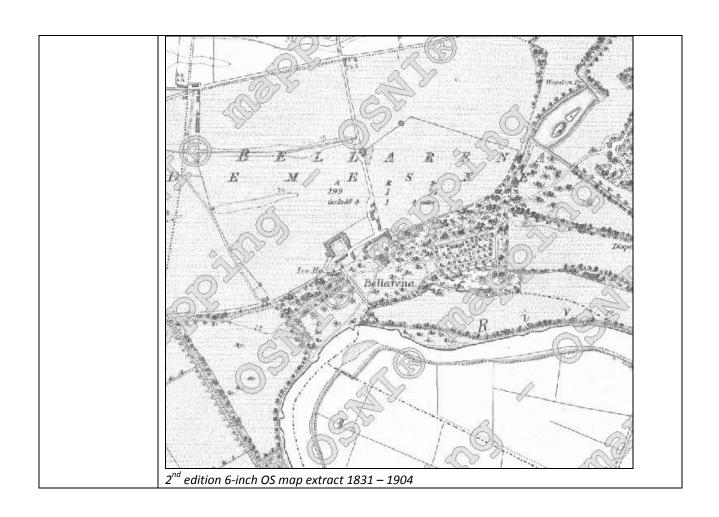
HB02/09/002E Lodge, Gates, Railings, Walls and Pillars. (1920 – 1939) **Exterior Description And Setting** Single storey gate lodge with coursed basalt walls, hipped slate roof and single chimney with three pots at apex. Two bay windows to front elevation (facing south) flank centrally placed sheeted door. Third bay window to east elevation (perpendicular to Seacoast Road) and located near front facade. Fourth bay window to west elevtion located near rear facade. Small extension to rear to match main building forming L plan. Sheeted door to east, 450 x 450mm four pane sash to north and west. Larger four pane sash to original north wall to east of the extension. The building sits back from Seacoast Road behind formal entrance gates to the Bellarena Estate. Double gates in cast iron electronically operated are flanked by two square plan (800 x 800mm) coursed basalt pillars with ball topped finials. Two pedestrian gates to each side are joined to the main gate by a basalt wall topped by cast iron railing. The wall curves out to further pillars at each side on Seacoast Road. **Historical Information** Built circa 1920 replacing two earlier lodges shown on 1831 map. Renovated in 1995 by Caroline Dickson Architects of Derry. References: Historic Buildings files U A H S North Derry by Girvan **Evaluation** Simple and pretty gate lodge which complements the entrance gates of the Bellarena Estate and which gives a suggestion of the architecture of the main house beyond. Important because of its continuing association with Bellarena House as are the entrance gates and associated gate screen and pillars. Landscape Context The Bellarena Estate retains important Historic Gardens L-002 (setting) Site Appraisal Sensitivity Situated within the parish of Ardmagilligan alias Tamlaghtard, the land of the Bellarena Estate Associations was leased from the Bishop of Derry in 1603 by William Gage followed by John Gage and remained in this family though names changed through marriage to Heygates in 1851. The 4th Baronet died in 1976, and shortly after that the property and contents were sold. The present owners acquired the place in c 1990. The amount of land has been greatly reduced and apart from the major outbuildings, main gate lodge and the dispensary all other parts of the estate and tenants building including Bellarena School, have been acquired by others. The Ordnance Survey Memoirs in 1835 record "Bellarena, the residence of Conolly Gage - the present dwelling house has been erected at two different periods: one part being built in 1797 and the other in 1822. The demesne is kept in the most exact order and with great taste. The garden and orchard consists of two acres and is in the highest state of cultivation and abounds with all kinds of fruits and flowers with extensive hothouses for grapes". The work of 1797 was carried out by Marcus McCausland, son of the heiress of Bellarena, who changed his name to Gage. Conolly Gage created the library and manipulated the third floor at the rear of the house in 1822. In the late 1830s Charles Lanyon (1812-89) remodelled the hall, created the billiard room bay and remodelled the main reception rooms and added the projecting porch. All this at the request of Conolly Gage's wife Henrietta whose sister Marianne, married to Marcus McCausland, had engaged the same Lanyon to rebuild Drenagh. The daughter of Conolly Gage, another Marianne, married Sir Frederick Heygate in 1851. The clock tower, steeple and associated buildings are not indicated on the Ordnance Survey Sheet of 1831 nor are the outlying barn and byres nor cart shed. The rear entrance gate lodge (HB02/09/004) was built c1860 while the main gate lodge at Seacoast Road (HB02/09/002E) around 1920 replaced a pair of gate lodges of 1797. The gates and railings were probably updated at this time. The land steward's house, walled garden and viewing gazebo (now not within the present estate) are all pre 1831. Sir John Heygate, 4th Bart was a novelist and journalist who married first Hon Evelyn, daughter of the Lord Burghclere who was first wife of Evelyn Waugh, writer. The architect for the recent restoration was Caroline Dickson. The contractor was Sidney Gamble of Strabane. References: The Civil Survey 1654-56 Simington Ordnance Survey Memoirs Vol. 11 p.85 A Guide to Irish Lodges of Ulster Victorian Architecture Dixon & Muthesius Buildings of North Derry by Girvan Mrs A Desmond Historic Gardens Ref: L/029

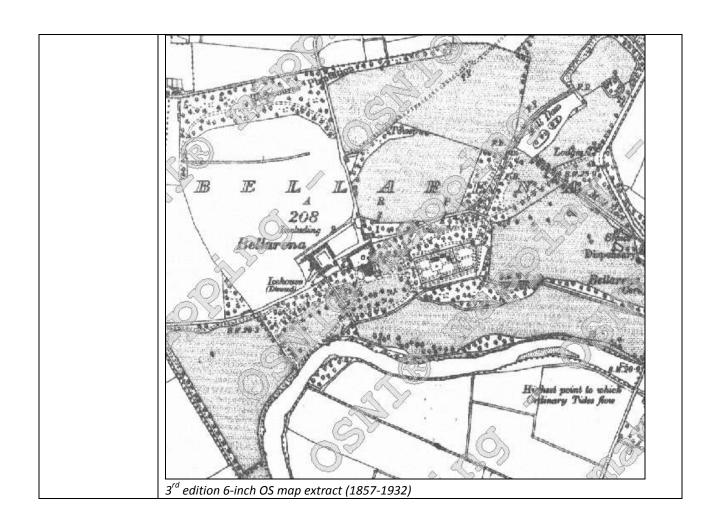
Recommendations

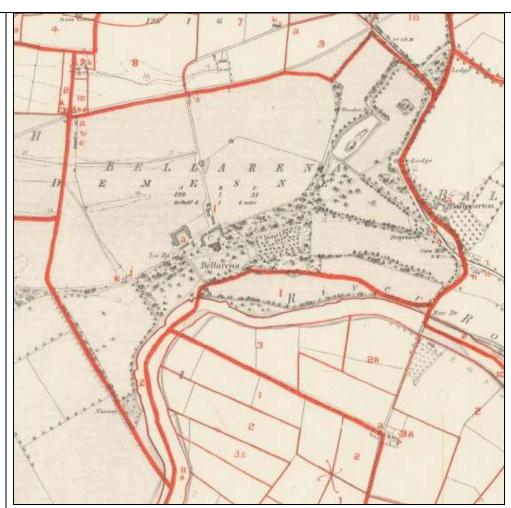
Mapping



Present-day mapping extract (www.osni.gov.uk)



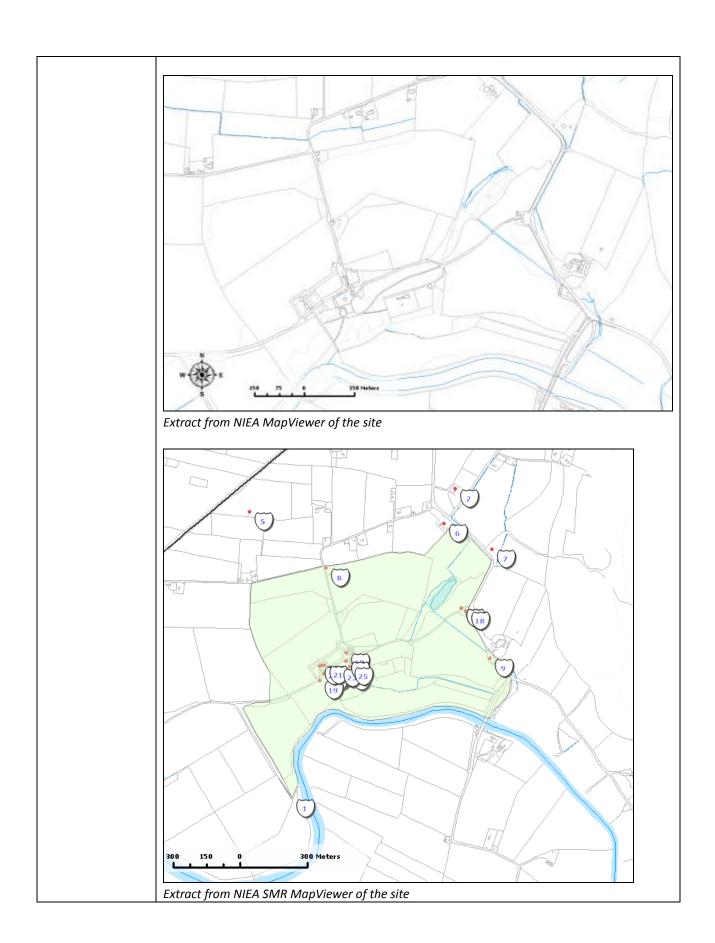




Extract from Griffiths Evaluation Mapping 1847-1864 (askaboutireland.ie)

No. and Letters of Beference to	No.	DH.	Description of Tenement.	Area	Rateable Annual Valuation.		Total Annual Valuation of Rateshla Property.	
Map.	Townlands and Occupiers. Immediate Lessors-		Description of Fentiment	Area.	Land	Boldings.		
1 ab cd cf ghi ji	BELLARENA. (Ord. S. 5.) SirFred.W.Heygate, Bt. William M'Quald, Peter Kane, Gavan Craig, William Begley, Martha Gilway, Thomas M'Intire, John Gilway, Thomas Stanfield, Charles Boyle, Hugh Doherty, Dispensary, James Moody, John Quinn,	SirFred.W.Heygate,Bt. Same, Sa	House,	171111111111111111111111111111111111111	£ s. d. 180 10 0	£ z. d. 103 0 0 23 0 0 1 15 0 0 15 0 0 15 0 0 15 0 0 15 0 0 15 0 0 15 0 0 15 0 0 15 0 0 15 0 0 15 0 0 15 0	£ s. c 263 10 23 0 1 15 5 0 0 15 0 15 0 15 0 15 0 15 0 1	
1 7	SirFred.W.Heygate,Bt. Guardians of the Poor of Newtownlimanudy Union, LENAMORE.	SirFred.W.Hoygate,Bt.	Salmon fishery. Total of Rateable Property, EXEMPTIONS: Dispensary. Total, including Exemptions,	199 1 31	160 10 0	139 5 0	5 0 6 301 15 6 0 15 6	

Extract from Griffiths Land Evaluation 1847-1864 (askaboutireland.ie)



References	http://maps.ehsni.gov.uk/MapViewer/Default.aspx
Plates	n/a
Additional Notes	n/a